Defining a biophysical framework for Freshwater Management Units of the Ruamahanga Whaitua

> Caroline Fraser – Aqualinc Research Ltd Ton Snelder – Land Water People

Outline

- What are Freshwater Management Units (FMUs)?
- An example introducing a method and terminology
- An example applying the method to the Ruamahanga Whaitua

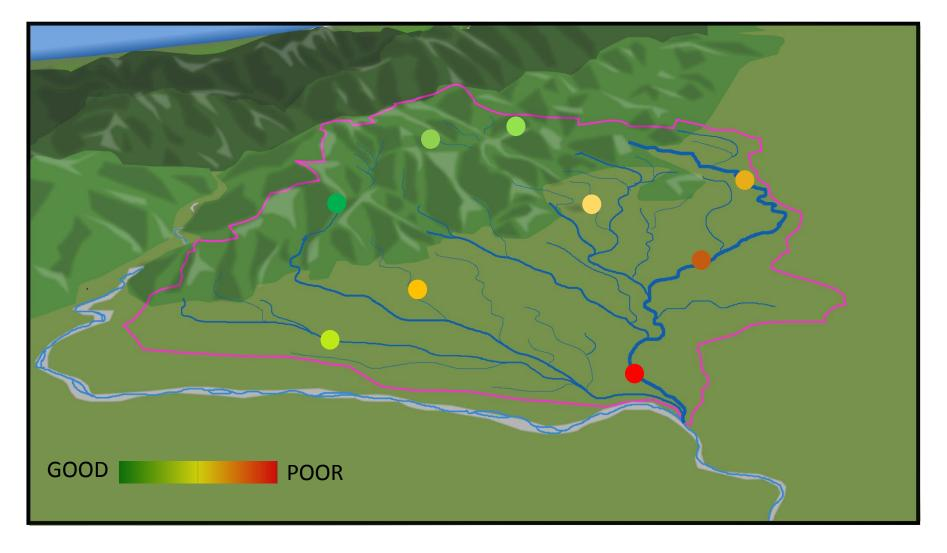
What are FMUs?

- NPS-FM definition of FMU:
 - "a water body, multiple water bodies, or any part of a water body determined by a regional council at the appropriate spatial scale for setting freshwater objectives and limits and for freshwater accounting and management purposes"
- NOTE:
 - Values and objectives apply to the water body (i.e a section of river, a lake, an estuary etc)
 - management and limits apply to its catchment (the upstream area that drains to the water body)

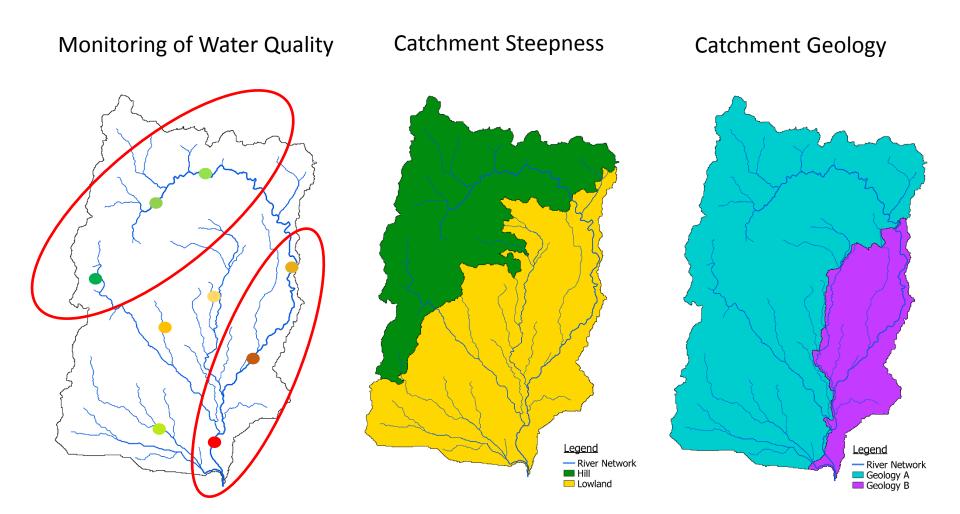
Proposed approach: A Bio-physical classification

- ASSUMES:
 - Water bodies with similar natural catchment characteristics are likely to:
 - Have similar states (e.g. water quality)
 - Have similar values (e.g. fishing, swimming, irrigation) and associated objectives
 - Respond in similar ways to pressures/change/management
- Provides a transparent and justifiable starting point for defining FMUs
 - Later on, can easily incorporate sites of special interest, social, cultural &/or economic considerations

An example — "fictitious" Can you see any patterns in the Observed water **Qatic hment of the catchment characteristics**?

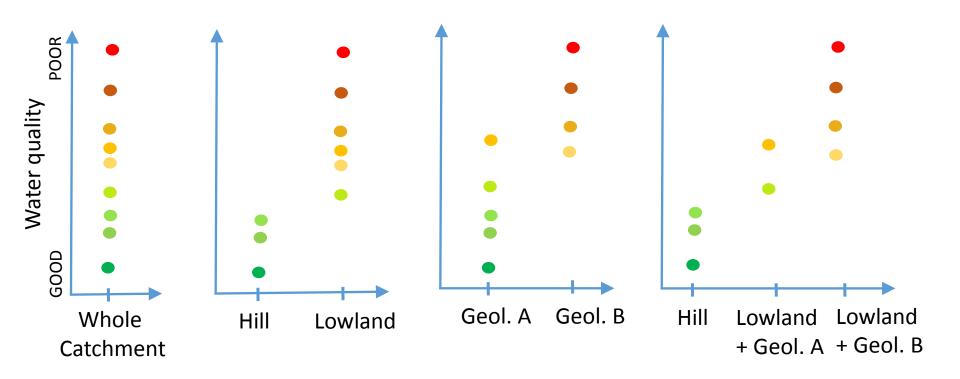


Looking for patterns between water body (river) state and catchment characteristics

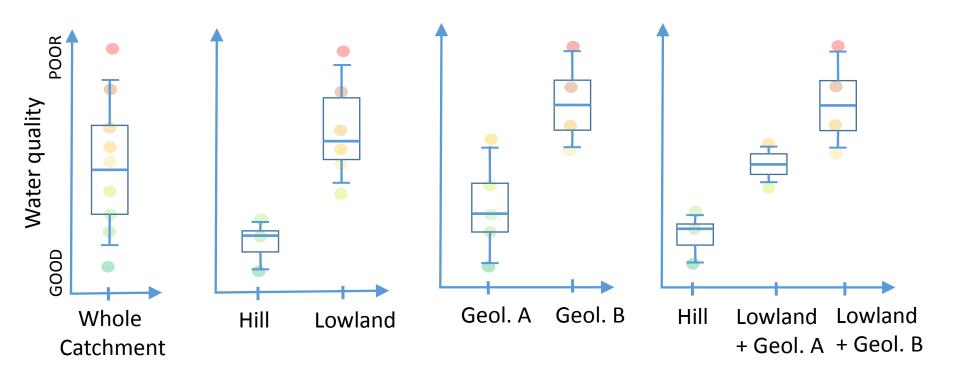




Can catchment characteristics explain differences in biophysical state?

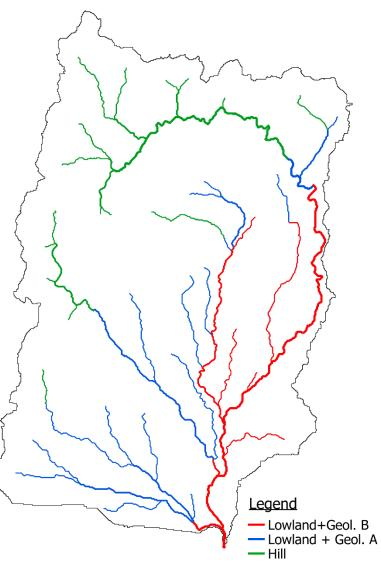


Can catchment characteristics explain differences in biophysical state?



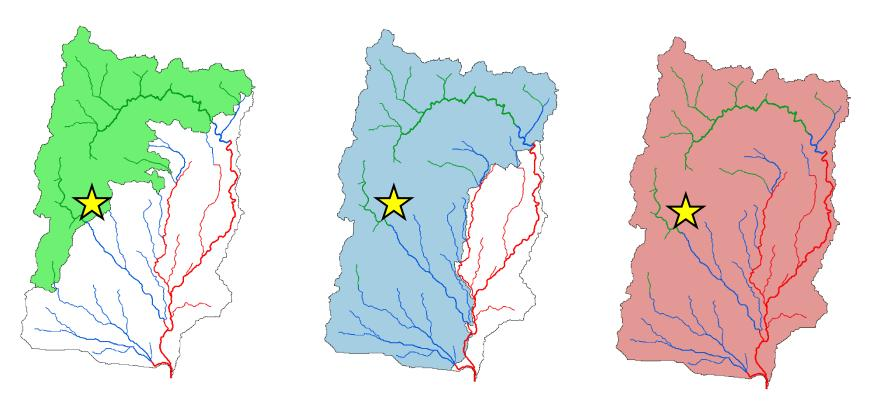
Management Classes

A management class is a grouping of similar *water bodies* (i.e. river sections) e.g.



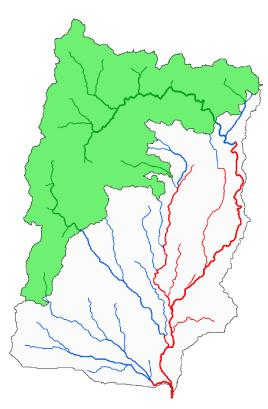
Management Zones

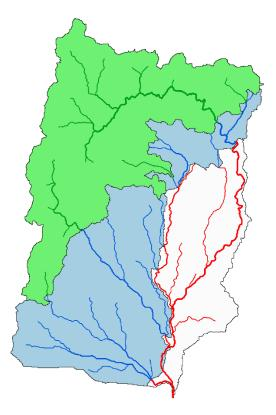
- Land areas that drain to a management class
- One zone for each class. Potentially many zones for a given location.

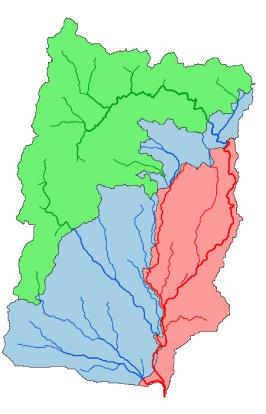


Example FMUs (1)

- Assume objectives:
 - Green A band, Blue B Band, Red C Band
 - To achieve this management regimes most restrictive in Green>Blue>Red zones

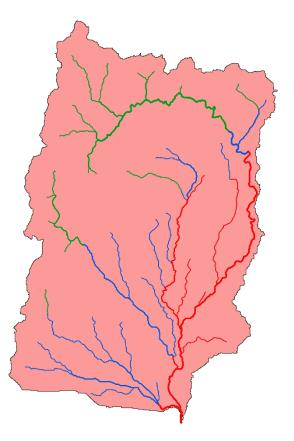






Example FMUs (2)

- Assume objectives:
 - Green, Blue, Red PRISTINE
 - To achieve this management regime the same across all zones



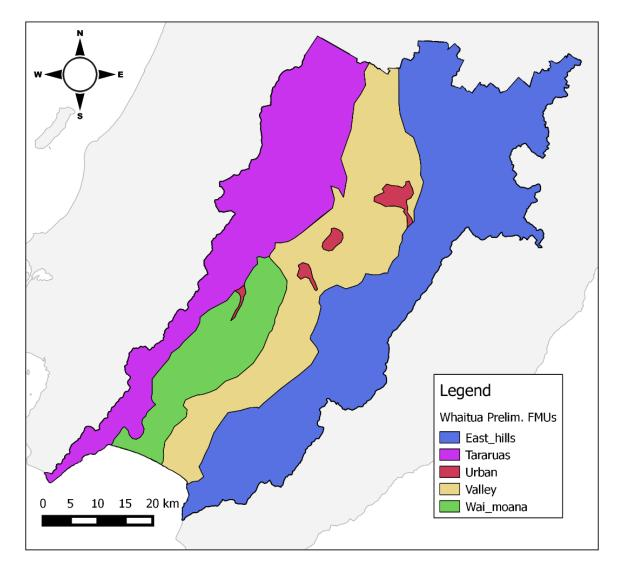
Any Questions?

- Is everyone comfortable with the terminology?
 - Management class
 - Management Zone
 - FMU
- Does it make sense that how management zones are "stacked" to form FMUs will depend on the objectives and management regimes defined by the Whaitua committee?

Application to Ruamahanga

- Applied same principles
- Complicating factors:
 - Many different biophysical states and objectives
 - Sparse monitoring network
 - Managing for both water quality and quantity

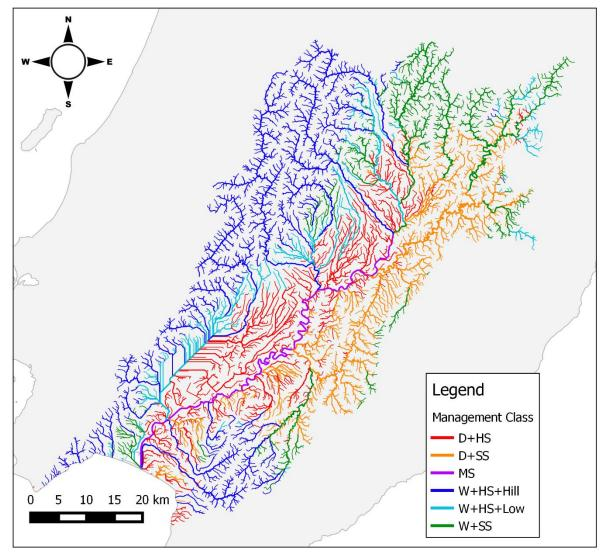
Whaitua Preliminary FMUs



Application to the Ruamahanga

- Collected together information about:
 - Topography, Geology, Rainfall, Temperature, Flow magnitude
- Compared catchment characteristics to observed or predicted state:
 - Water Quality:
 - Chemical: NO₃-N, TN, DRP, TP, NH₄-N
 - Bacterial : E. coli
 - Ecological: Periphyton, MCI, QMCI
 - Clarity
 - Water Quantity:
 - Water supply reliability
 - Fish habitat response to change in flow

Management Classes – water quality



Rainfall: W - Wet

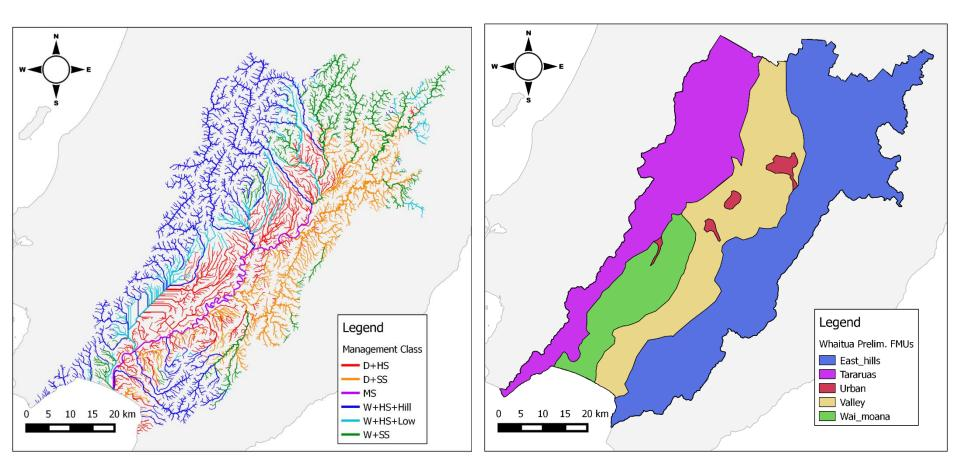
D - Dry

Geology:

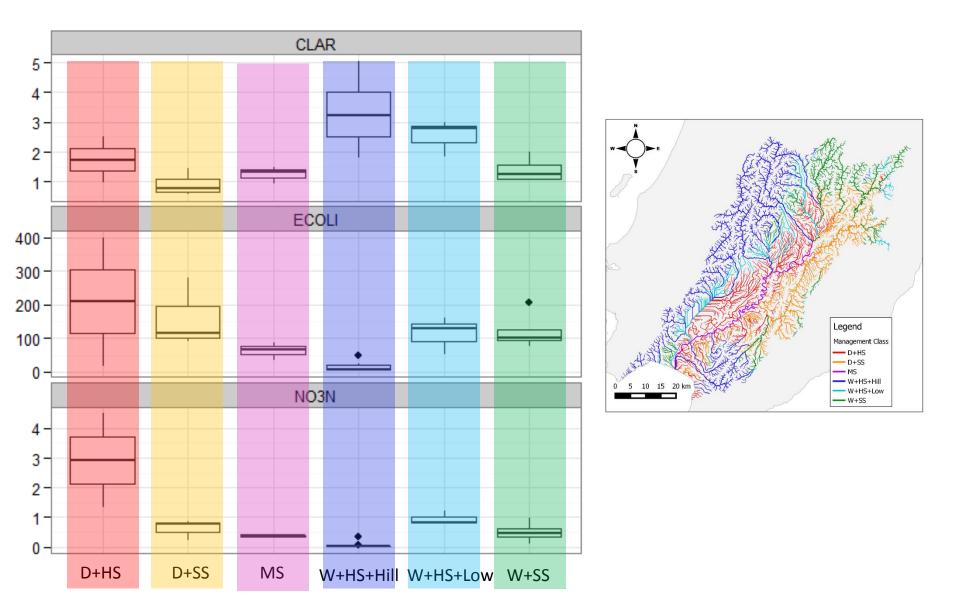
HS – Hard Sedimentary SS – Soft Sedimentary

Slope:

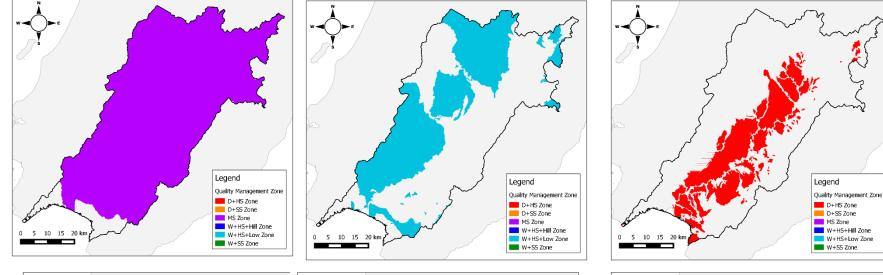
Hill – Upstream >17° slope Low – Upstream <17° slope

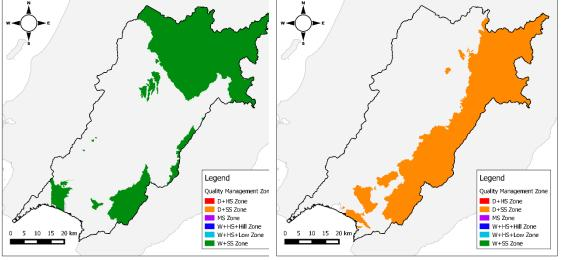


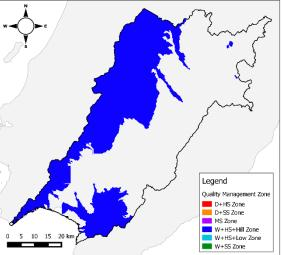
Variation in water quality by management classes



Management Zones (quality)



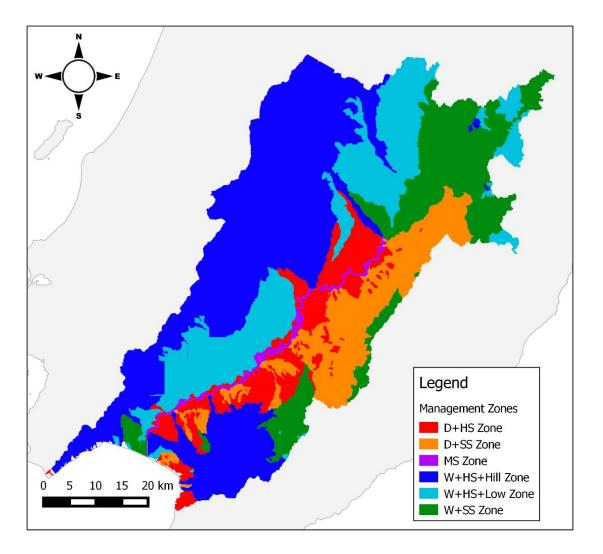




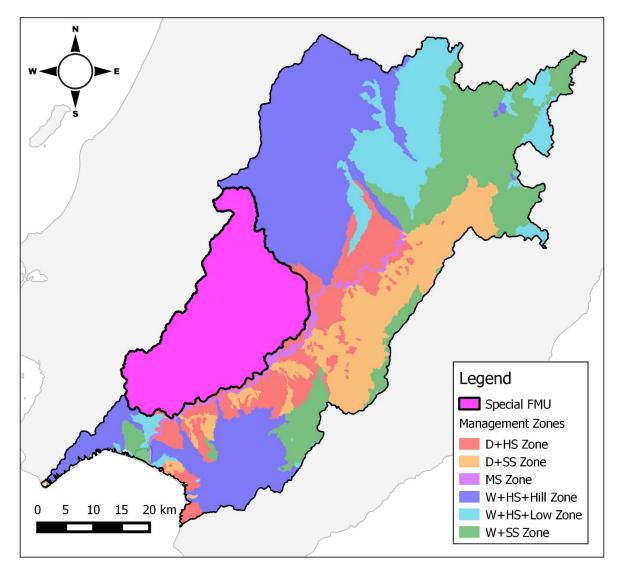
Example objectives

- Gave each class an overall water quality score
- Use the score to rank the classes
- Assume that the classes with higher water quality would have more stringent objectives, hence associated management zones with more restrictive management regimes
- RANKING: (from highest WQ to lowest)
 - W+HS+HILL>W+HS+LOW>W+SS>D+HS>D+SS
 - MS kept separate

Example water quality FMUs



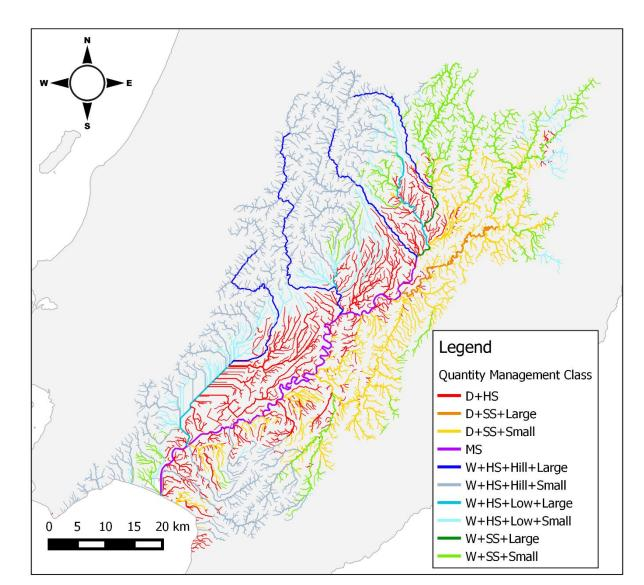
Special FMUs



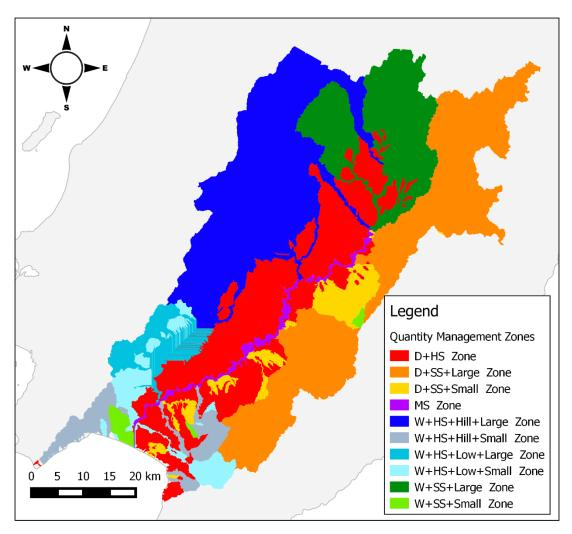
Water quantity classes

- Followed the same process as for quality classes, but looked at variability in :
 - Hydraulic Fish Habitat
 - Water Supply Reliability
- Variation in fish habitat also required river size to be included in classification

Management Classes - quantity



Example Management Zones - quantity



Summary

- Presented a bio-physical approach to developing FMUs
- Approach is based on:
 - Management Classes
 - Management Zones (LEGO BLOCKS)
- FMUs are developed by stacking the lego blocks
 - HOW you stack the blocks depends on *management class* objectives, and *management regimes* (e.g. limits and other actions) in each *management zone*
 - Objectives and management regimes will ultimately be defined by the Whaitua committee
- Special areas can be introduced as special FMUs
- Other types of information (i.e. other biophysical attributes, social, cultural, economic factors) can easily be incorporated into this framework

Next steps

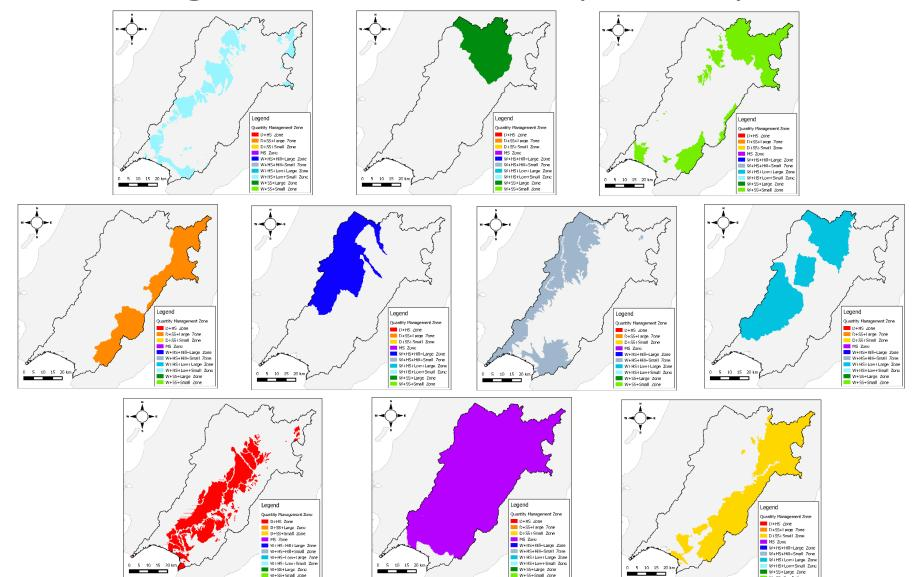
- Look at how the management zones line up with what we know about groundwater
- Iteration to refine zones as objectives, management regimes, policy requirements/constraints, modelling outputs are considered

Thank you

• Questions? Comments?

Extra Slides

Management Zones - quantity



W+SS+Small Zone