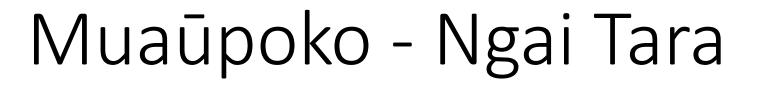
Muaūpoko Tribal Authority Inc. 👡



306 Oxford Street Levin 5510 - PO Box 1080 Levin 5540

Presentation to GWRC RPS Change 1 Hearing

29 June 2023



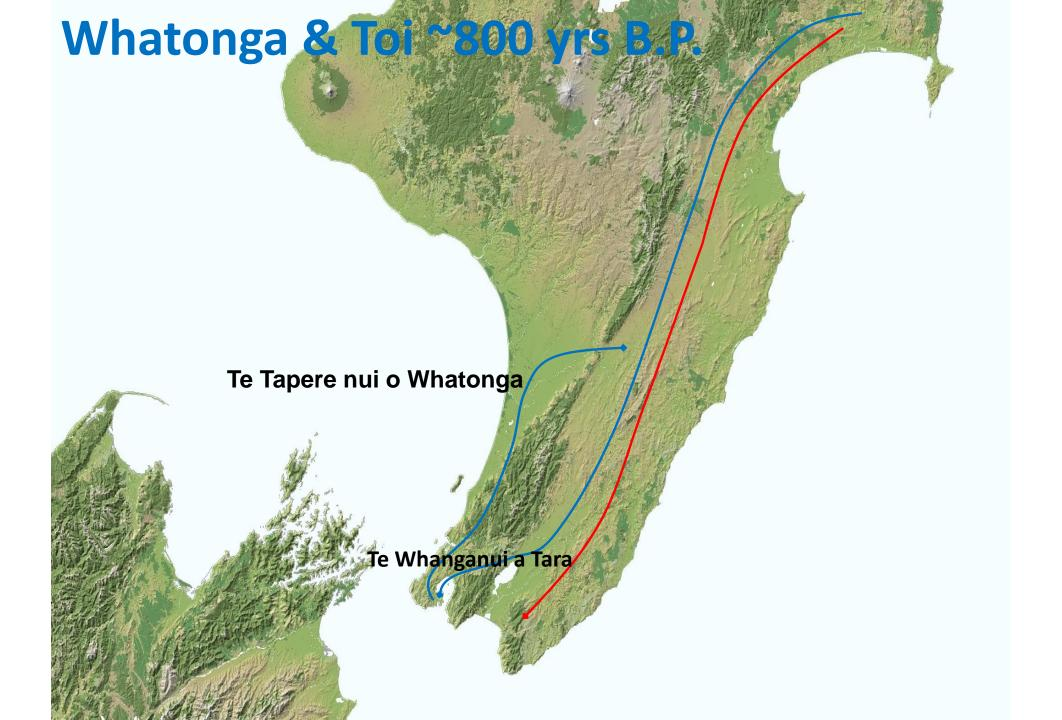
The people who are descended from Tara that live at the head of the fish

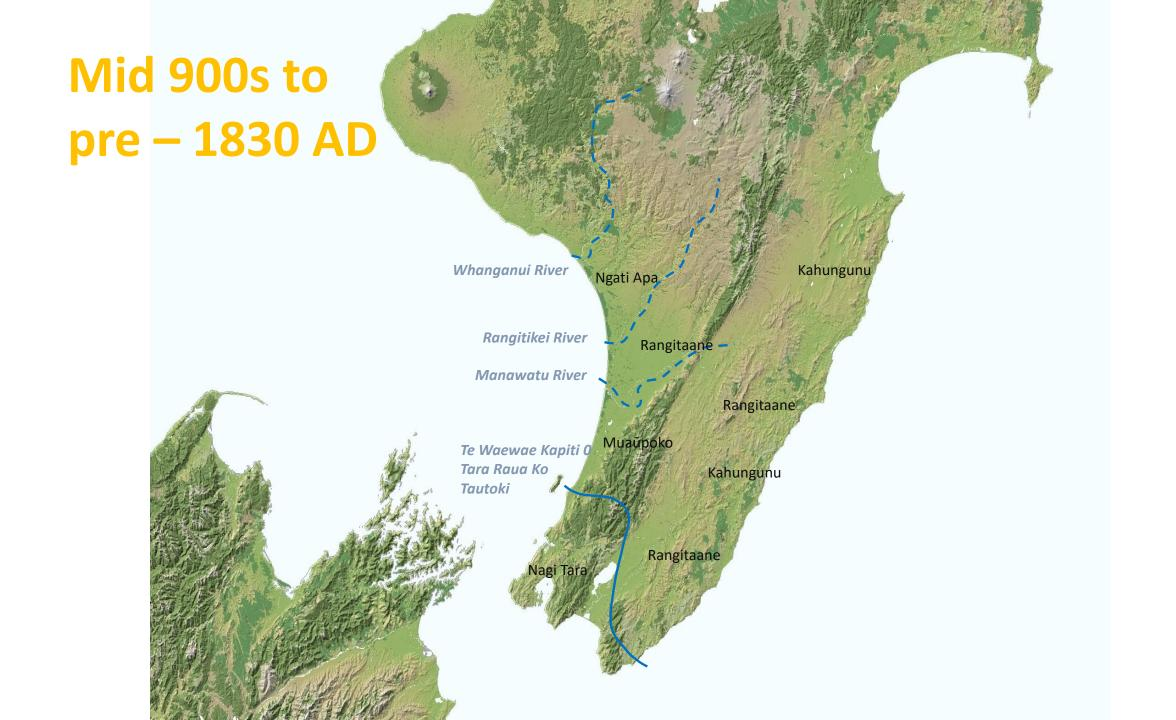
Ko Ngai Tara o Mua Ūpoko o Te Ika a Maui

Te Whanganui a Tara

Maunga Tararua

 Te Waewae Kapiti o Tara raua ko Rangitane/Tautoki



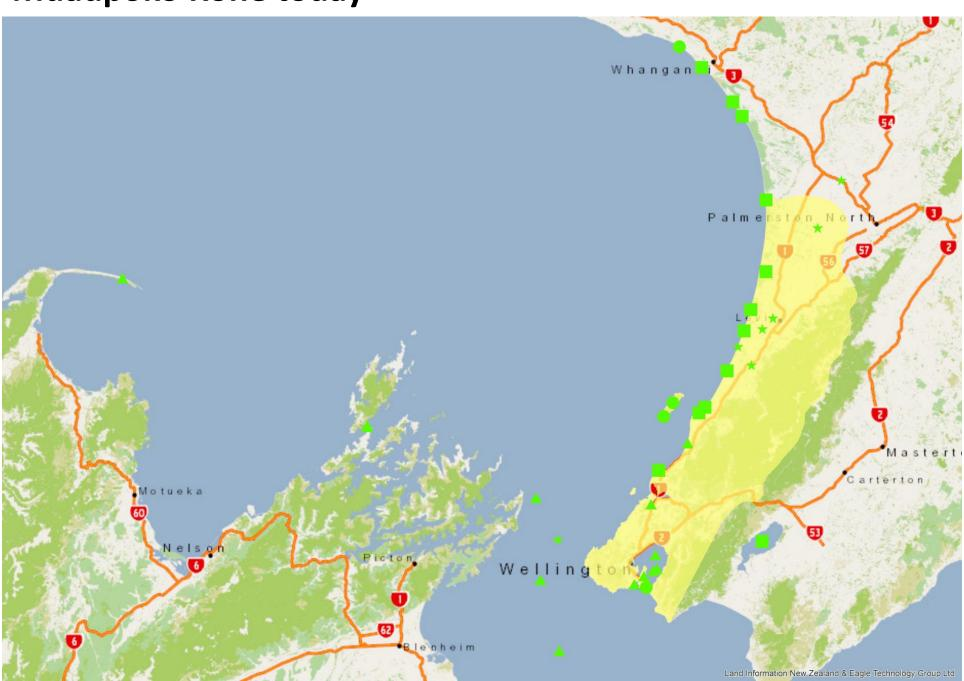


Ngati Toa 1820-1830 AD **Ngati Raukawa** Kahungunu 1820-1830 AD Rangitaane Rangitaane Muaupoko Kahungunu Rangitaane

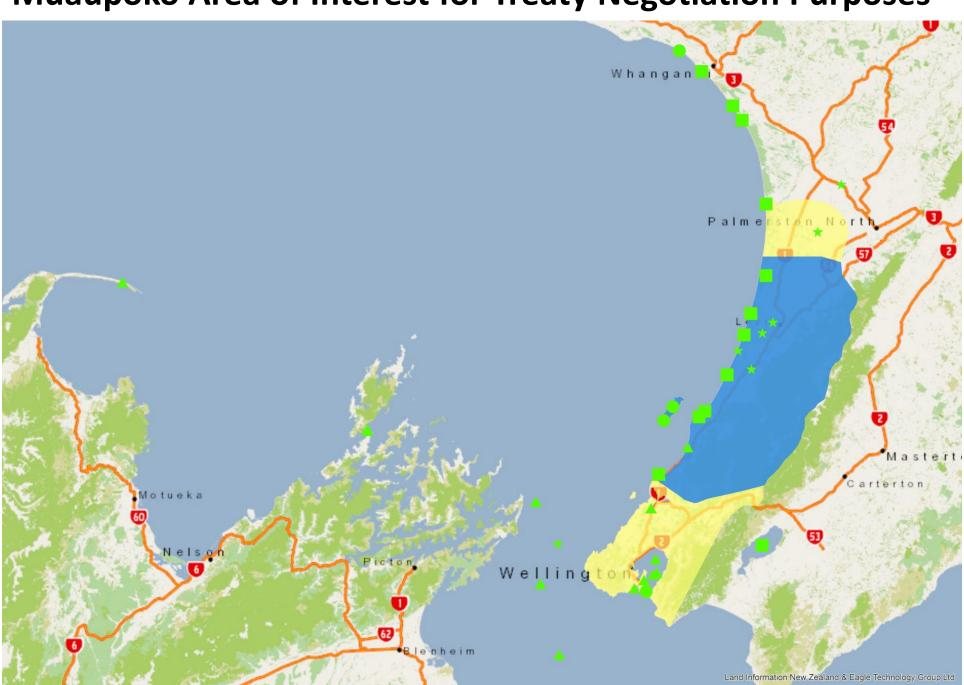
Muaūpoko Waiata and Moteatea evidence our association



Muaūpoko Rohe today



Muaūpoko Area of Interest for Treaty Negotiation Purposes



• This rohe map represents the area over which Muaūpoko exercises kaitiakitanga for the purposes of the Resource Management Act 1991.

This rohe extends into the regions or districts of these local authorities: Regional Council

Horizons Regional Council (Manawatū-Whanganui)

Greater Wellington Regional Council

Territorial Authority

Manawatū District Council

Horowhenua District Council

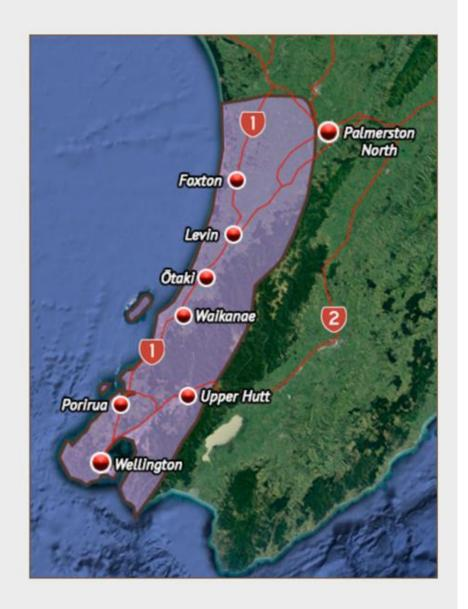
Kāpiti Coast District Council

Upper Hutt City Council

Hutt City Council

Porirua City Council

Wellington City Council



Rohe (Tribal Area) Hapū and Marae Representative Organisations

Contact information for hapū and marae may be provided by the Representative Organisation at their discretion. Hapū are associated with all Marae.

Hapū

Hapū

Ngãi Te Ao

Ngārue

Ngāti Hine

Ngāti Pāriri

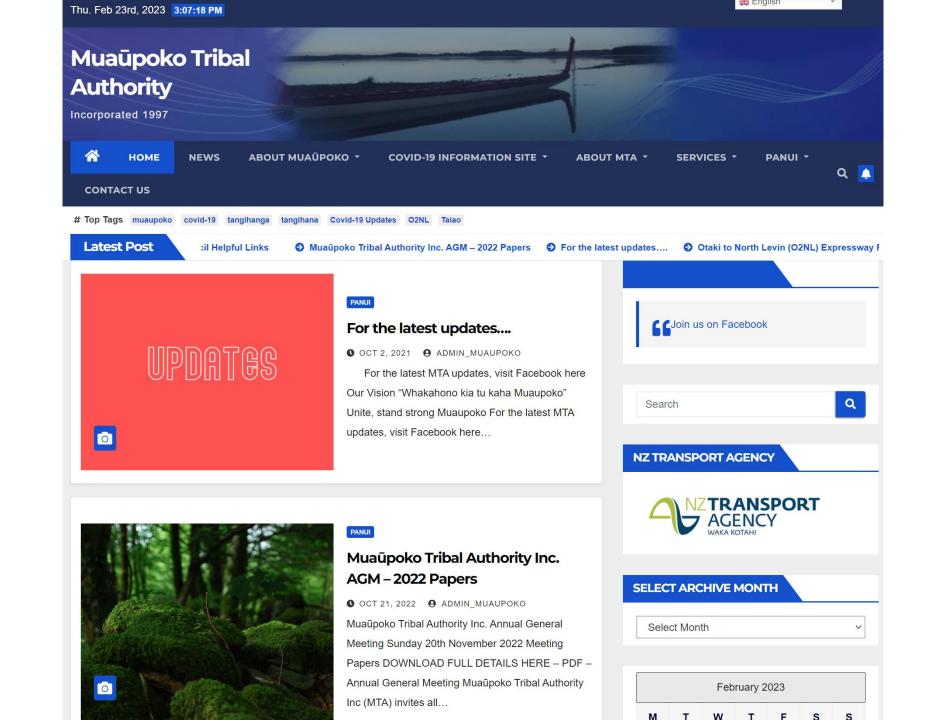
Ngāti Tamarangi

Ngāti Whanokirangi

Punahau

Marae

Marae	Wharenui	Location
Kawiu	Te Huia o Raukura	294 Kawiu Road, Levin
Kohuturoa	Pāriri	306 Hokio Beach Road, Hōkio Beach

























Whānau learning together









Muaupokotanga Wananga



Learning about Muaūpokotanga - Pepeha, Waiata, Haka, Mau Rakau, Mahi Toi (Murals)



Kahui AKO – Teachers Muaūpokotanga Day















Much of the knowledge about early NZ Maori has been a result of findings in our historic rohe



Waka fragment

https://mch.govt.nz/he-hononga-tangata-he-hononga-tipuna-awakairangi-waka-relocation



WAITANGI TRIBUNAL

WAI 264

CONCERNING the Treaty of Waitangi Act 1975

AND a claim by A Taiaroa for iwi of the National Maori Congress affecting Railway Land Disposals

TO the Honourable Doug Kidd, Minister of Maori Affairs

AND TO the Honourable D A M Graham, Minister of Justice the Honourable Morris McTigue, Minister of Railways

REPORT ON WELLINGTON RAILWAY LANDS

The Crown-Congress Joint Working Party seeks a scheme for the disposal of surplus railway lands in the Wellington region from the south coast north to Pukerua Bay in the west and north to Maymorn in the Upper Hutt Valley in the east. The Joint Working Party has undertaken research and identified the groups in schedule A as the groups with an interest in that district, and the person and organisations as shown in that schedule as the bodies currently representing them.

We have heard representatives of the groups concerned, giving notice of our intention to do so to others with claims affecting the district as shown in schedule B and to other organisations as shown in schedule C. There were no objections to the Joint Working Party's intention to treat with the groups in schedule A through the persons or organisations shown.

Accordingly, the Tribunal has resolved that the Crown would not be acting contrary to the Treaty to effect an arrangement or agreement for the sale of railway lands in the district with the person and organisations in schedule A.

DATED at Wellington this 21st day of December 1992

[Signed E T J Durie]

WAI 264

SCHEDULE A

Groups with interests in the District

Mua-Upoko

Ngati Toa

Ngati Rangatahi

Rangitane

Ngati Ira

Represented By

Runanga ki Mua-Upoko Incorporated

Te Runanga o Toa Rangatira Incorporated

Roger Herbert

Te Runanga o Rangitane

Wairarapa Maori Executive Taiwhenua

Wellington Tenths Trust

TE WHANGANUI A TARA ME ONA TAKIWA

REPORT ON THE

Wellington District

WAL 145

WAITANGI TRIBUNAL REPORT 2003



"No Treaty breach findings have been made in relation to Rangitāne and Muaūpoko, because we consider that they lost their rights to land within the Port Nicholson block prior to the arrival of the Crown. Nevertheless, we consider that the long history of occupation of Te Whanganui-a-Tara and the surrounding area by these and related peoples should be recognised in a meaningful and public way by the Crown, local bodies, and other iwi."

TE WHANGANUI A TARA ME ONA TAKIWA

REPORT ON THE
WELLINGTON DISTRICT

WA1 145

WAITANGI TRIBUNAL REPORT 2003



"We recognise that tangata whenua also has a broader meaning, and that tangata whenua connections remain for all who can claim them through whakapapa and historical association, but tangata whenua rights are based on current ahi ka. Tangata whenua rights imply 'ownership'; tangata whenua connections do not imply ownership. Tangata whenua rights, and any sense of 'ownership' that went with them, were lost if ahi ka was lost by conquest or abandonment. However, tangata whenua historical connections can remain forever."









