
Make your mark

Land use planning in Porirua



October 2017

What is land use planning?

- It is purposeful planning about how we manage our resources
- District plan takes a 30 year view of the City
- Lasts for 10 years typically
- You could call it a "rule book" on how we do things in the City under the RMA – it has policies, rules and objectives.

October 2017 **porirua**City

Porirua is changing

- Harbour health
- Housing affordability
- Transmission Gully
- Natural hazards

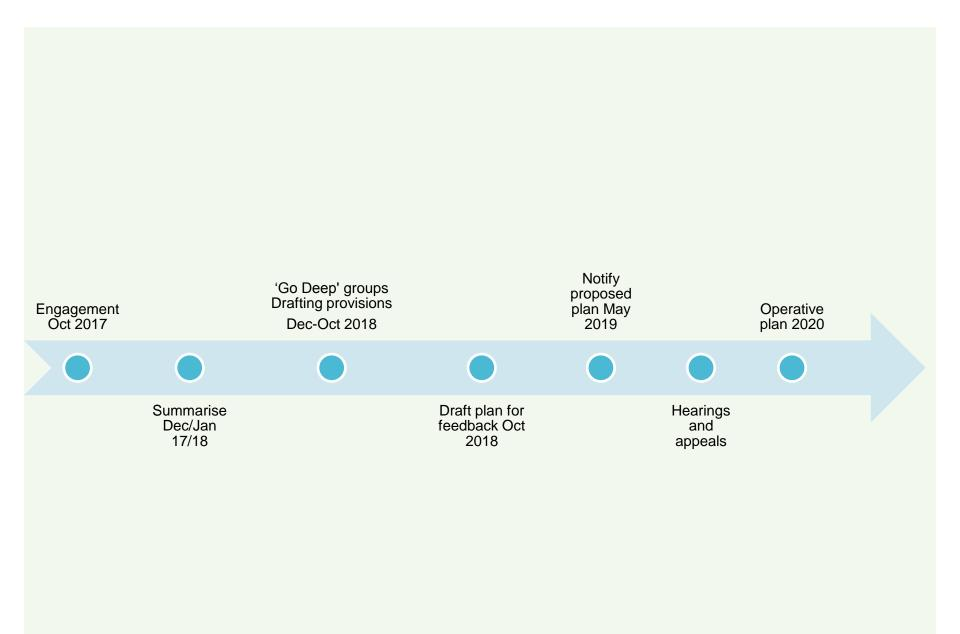






Make your mark

October 2017 poriruacity



Make your mark

October 2017 poriruacity

Proposed Natural Resources Plan

Hearings start May 2017 Coast, soil, discharges, fresh water & air

Operative – 2020(?)



Whaitua – Catchment based

Whaitua to make recommendation s to GWRC July 2018 Includes objectives and direction for land use & water quality

Plan Change notified late 2018



PCC DP Review
- land use &
development

Draft plan consultation in Oct 2018 Consistent with objectives and outcomes from Whaitua

District plan notified May 2019

Key outcomes for District Plan

Maintain and enhance our harbour

Make your mark

- Focus on quality growth across the City
- Enable increased business and employment opportunities
- Plan for a resilient, sustainable and affordable City
- Prepare for the risks and opportunities from regional projects such as Transmission Gully
- Retain Porirua as a great family friendly City

October 2017 **porirua**city

How we live and grow Issues

- Where do we grow
- Housing affordability
- Development and building standards



10,000 people



5,500 homes



Examples of housing types



Standalone - low density



Semi-Detached – low/medium density



Terraced – medium density

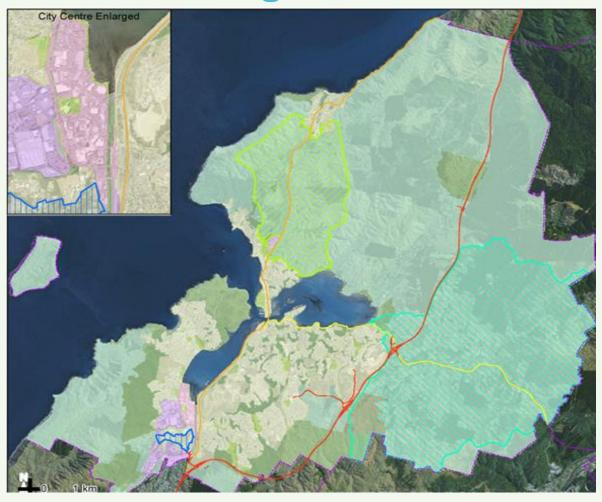


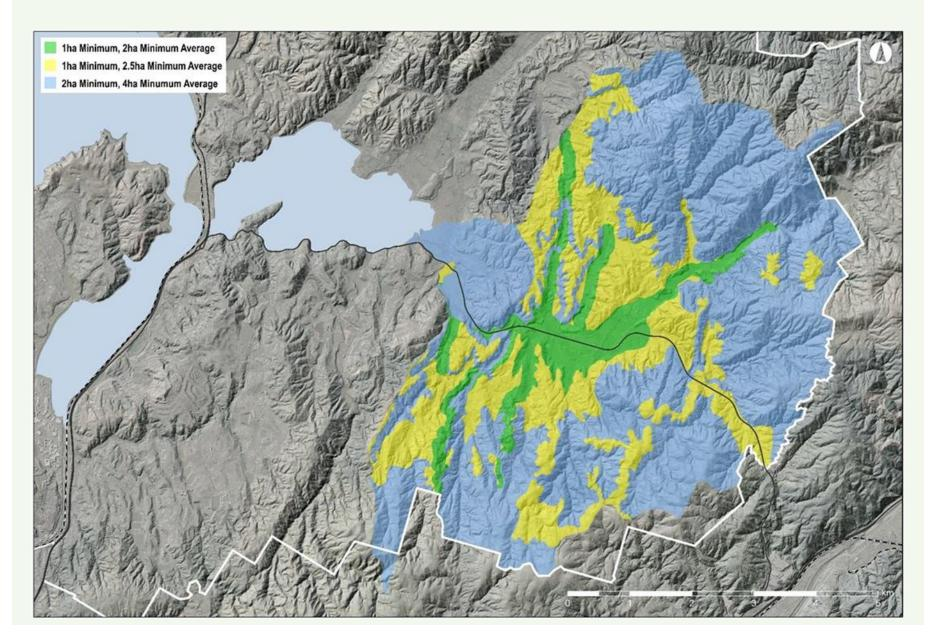
Standalone Detached infill Semi-detached Terrace Apartment

Make your mark October 2017 **porirua**City



Current future growth locations





Make your mark October 2017 **poriruc**ity

How we live and grow Outcomes and options

- A City where most people can afford a home
- Quality infill housing
- Rural lifestyle blocks
- Retaining neighbourhood character

October 2017 **porirua**City

How we live and grow

What matters to you about how we live and grow?

October 2017 **porirua**City

How we look after our environment

Issues

- Poorly managed development harms the harbour
- Identify and protect our significant areas of native bush due to extensive loss over time
- Identify and protect our significant landscapes




Make your mark October 2017 **porirua**city

District Plan – what can it influence?

Zoning - balance between infill & greenfield development, taking into account sensitive receiving environments

Zoning - residential & commercial land near link roads and interchanges to take advantage of TG opportunities

Introduce objectives and policies to support healthy harbour & enable quality growth



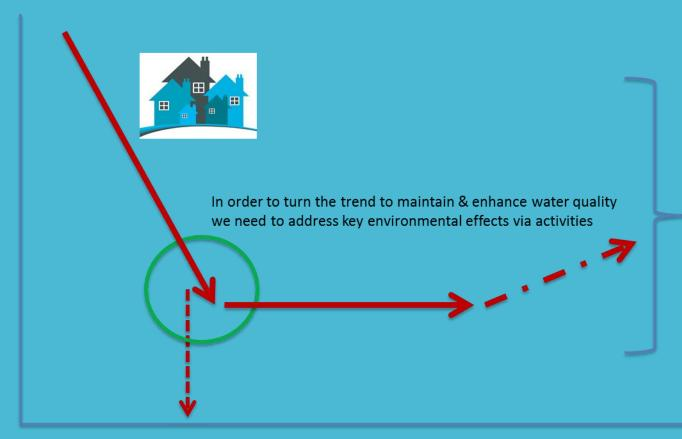
Restricting zinc and heavy metals in roofs of dwellings

Earthworks – sediment and erosion control measures

Water sensitive design standards with subdivision and land use consents

Standards to support hydro-neutrality & onsite water supply

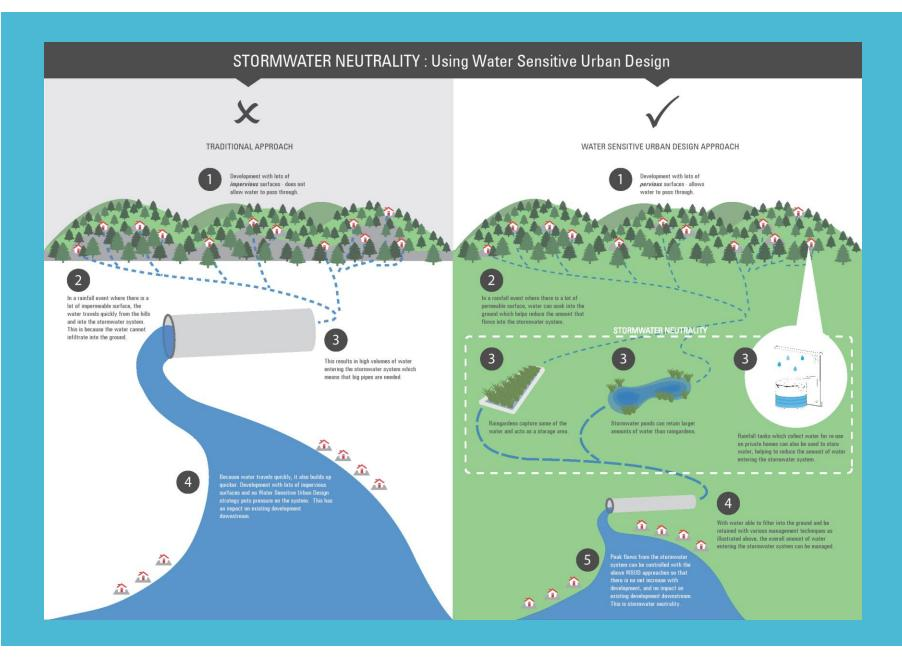
Existing dynamic



Harbour needs a package of improvements

- · Pipe capacity
- Network upgrade(s)
- WSUD measures
- Planting
- · Retiring land
- Improved land use development tools
- Environmental offsets
- Hydraulic neutrality

Time / Intervention



There is a link to infrastructure

Wellington Water Priorities

- Flooding
- Resilience
- Waterway health
- Catering for growth

PCC Infrastructure Strategy

- Wastewater Treatment Plant
- Capacity of main WW trunk line
- Renewals
- Resilience
- NGA Modelling
- Cost / rate balance

Transportation

- Transmission Gully
- Revocation Process



How we look after our environment

Outcomes and options

- Improved earthworks standards
- Stormwater neutrality and water sensitive urban design
- Identify and protect significant native bush and landscapes
- Environmental enhancements through subdivision process

Make your mark October 2017 **porirua**City

How we look after our environment

What matters to you about how we look after the environment?

October 2017 **porirua**City

How we move

Issues

- Transmission Gully
- Balanced transport network
- Connected communities

October 2017 **porirua**City

Transmission Gully & proposed revocation







Make your mark

October 2017 poriruacity

How we move

Outcomes and options

- Potential zone changes
- Encourage development of alternative transport networks
- Encourage structure planning
- Have regard for future road networks in subdivision
- Proposed revocation State Highways
- New technologies electric vehicles
- Revise parking requirements in some places

Make your mark

October 2017 poriruacity

How we move

What matters to you about how we move?



Make your mark October 2017 **porirua**City

How we do business Issues

- Enable increased business and employment opportunities
- Character & use of village and suburban centres
- A lot of space underperforming

October 2017 **porirua**City

How we do business Outcomes and options

- Improve connectivity, increase foot traffic, review minimum parking standards
- Target business development to the city centres
- Introduce urban design guides and encourage active street edges
- Enable further investment and development around village and suburban centres
- Identify future areas for business and industries

Make your mark October 2017 **poriruc**ity

How we do business

What matters to you about how we do business?



Make your mark October 2017 **poriruc**ity

How we reduce natural hazard impacts

Issues

- Porirua is subject to many natural hazards including:
 - Flooding
 - Earthquakes
 - Liquefaction
 - Tsunami
 - Landslips
 - Sea level rise
- Not very resilient at present

How we reduce natural hazard impacts

Outcomes and options

- Understand the risk of each natural hazard well
- Plan for city growth while managing risks posed by natural hazards
- Coastal hazards

October 2017 **porirua**City

How we reduce natural hazard impacts

What matters to you about how we reduce natural hazard impact?

How we play

Issues

- Our communities are disconnected from the harbour
- Uninviting public spaces in some parts of the city such as the city centre
- Provide good access to quality parks and waterways for the wide range of recreational and community activities

Make your mark

October 2017 poriruacity

How we play

Outcomes and options

- The coast: focus on maintaining public access and enhancing where possible
- Waterways: esplanade strips/reserves at subdivision
- Ensure parks and connections to them are included in all large-scale developments
- Principles for buildings and development next to the harbour
 ensure they face/enhance the harbour

Make your mark October 2017 **porirua**City

How we play

What matters to you about how we play?

Next Steps

- Summarise feedback & distribute
- Establish "go deep" groups on hot topics
- Draft provision writing
- Draft Plan out for feedback in October 2018

Want more info?

Ph: 04 237 5089

Email: dpreview@pcc.govt.nz

www.poriruacity.govt.nz/makeyourmark

Sign up to receive our updates &/or expression of interest to engage in hot topics