Appendix D: Esther Bennett (Buddle Findlay) emails

From: Esther Bennett
To: Anna McLellan

Cc: <u>David Allen; Simon Cager (InTouch); Caroline Van Halderen,; Shannon Watson</u>

Subject: Eastern Bays Shared Path - follow-up actions to meeting of 9 November 2020 [BUD-LIVE.FID762079]

Date: Friday, 13 November 2020 3:39:10 PM

Attachments: <u>image003.png</u>

Whiorau Reserve_update.pdf North of Bishops Park_update.pdf HW Shortt Park_update.pdf Overview_update.pdf

Dear Anna

Please find below a response to the matters discussed on Monday.

The confirmed matters are:

- HCC's team has further considered the pest management provision. The lump sum approach
 that was suggested by Stephen as a means to avoid further arguments over time etc has been
 adopted. HCC has also recognised, despite its position that the original amount was sufficient,
 GWRC's desire to see the \$ increased. Part of the discussion at the meeting is what more
 would HCC be willing to do over and above the strict effects of the project. Condition
 EM.1B(a) will be changed to read "provide up to a maximum of \$60,000 for pest management"
- In relation to litter HCC proposes adding a new (c) to Condition EM.1B (an alternative option is
 to place it within Condition GC.7(j) but that is construction focussed) that reads "Will undertake
 a 6-monthly rubbish clean up along the shared path and adjacent beaches." Condition
 EM.1(e) requires a consequential change to read at the end "and Condition EM.1B(c)."
- Condition EM.9 will be changed to read "The HEP must address and/or include the following within the protection areas... (e) opportunities to enhance Little Penguin habitat including providing and maintaining at least 100 permanent nesting opportunities, including the provision of nest boxes, within the protection areas".
- Roger mentioned having dog signage should also be educational. HCC has no issue with that and such outcomes were intended through the design process. Signs are presently contained within condition LV.7 (k) with very broad parameters. HCC does not consider that specific wording changes are required and any detail provided should not reduce the effectiveness of the signs (often tied to simplicity and legibility) and the need for different signs in different places. Therefore care is required. But if GWRC requires actual specific reference then an advice note could be added to LV.7 that says "Any dog control signage developed under this condition should, as appropriate in the circumstances, include an explanation as to the ecological benefits of keeping dogs on lead. This may be in written or pictorial form."

The above matters will be changed in HCC's evidence. Alternatively, if the reporting officer wishes, they could be incorporated into the s 42A report version.

In relation to oystercatchers this is the subject of ongoing discussions between John and Roger. We understand that Roger is getting into the detail and he and John have discussed a joint site visit. HCC is happy for that to occur and we understand that John and Roger are organising it now. Presently (and subject to further discussions) HCC's position is:

- John Cockrem has completed an oystercatcher nesting survey and found one oystercatcher nest on the offshore rocks (outside the project footprint) between Sorrento Bay and Lowry Bay.
- HCC's position (relying on John) is:
 - The protection area plans previously provided were poorly explained. Attached are new versions which do not differentiate between the areas (penguin/shorebirds) as these were, following John's site visit, not accurate of the current, nor intended state of

those areas.

- The protection areas provide 21,900 m² of fenced off habitat for foreshore birds, including oystercatchers. That reduces the effect of the project (in John's opinion) on oystercatchers to no more than minor.
- But John is very keen to also have part of the beach alongside the Bishops Park
 protection area dog excluded for 6 months (August January inclusive). Part of the
 discussion at the meeting is what more would HCC be willing to do over and above the
 strict effects of the project. While dog exclusion requires a bylaw to be implemented
 which is a separate statutory process HCC is willing to commit through a condition to
 seeking such an outcome BUT it cannot guarantee the outcome of that process.
- Therefore, in relation to oystercatchers (and seabirds more generally) HCC presently proposes (but will update you next week if there are developments from discussions):
 - That the attached protection area plans replace those provided on 22 October 2020.
 - That condition EM.9(c) be tweaked to read after revegetation "or maintenance of vegetation free areas in accordance with (f)". This is needed to ensure that areas are identified and kept appropriately open for foreshore birds (including oystercatchers).
 - To add a new provision EM.1B(d) that the Consent Holder must "within six months of the commencement of consent initiate the required statutory process to exclude dogs for the months of August to January inclusive each year from the foreshore and beach area of Robinson Bay abutting the North of Bishop Park protection area and running for the same length, as shown in Appendix 1."
 - A new condition EM.1C(c) that reads "If the oystercatcher nest located off the point between Sorrento Bay and Lowry Bay has resulted in oystercatcher chicks being raised no Construction Works shall be undertaken between the southern end of Howard Road to the northern Lowry Bay Boatshed in the months of December and January."

We hope the above address GWRC's outstanding concerns and we look forward to hearing back from you.

Н	ave	а	great	wee	kend.
---	-----	---	-------	-----	-------

Nga mihi

Esther

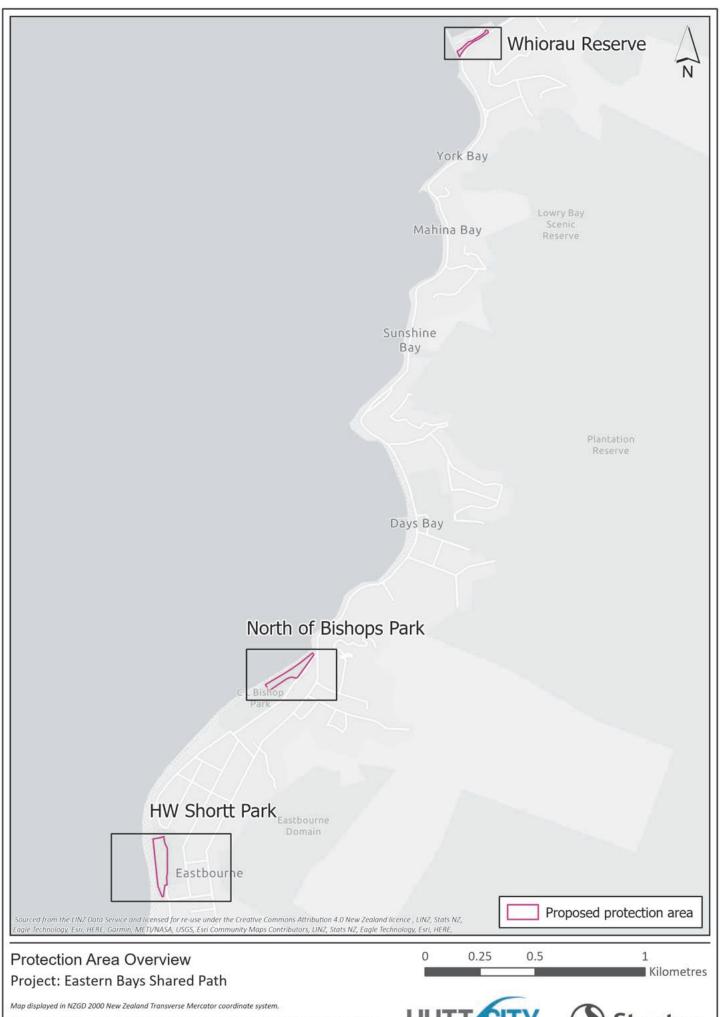
ESTHER BENNETT | SENIOR ASSOCIATE | BUDDLE FINDLAY

Aon Centre, 1 Willis Street, PO Box 2694, Wellington 6140 P +64 4 499 4242 | DDI +64 4 462 0857 | M +64 27 490 6115 esther.bennett@buddlefindlay.com | www.buddlefindlay.com

CLIENT CHOICE AWARDS					
2020 WINNER	beaton				
Winners for the seco	nd year running				

Buddle Findlay produces a range of topical legal updates. If you would like to subscribe please click here

This email (including any attachments) is confidential and contains information which may be subject to legal privilege. If you have received this email in error, you may not read, use, copy, or distribute any part of it or disclose its content or existence. Please notify the sender immediately and delete all copies of this email, including any attachments, from your system.



Map displayed in NZGD 2000 New Zealand Transverse Mercator coordinate system.

This document has been prepared based on information provided by others as cited in the data sources. Stantec has not verified the accuracy and/or completeness of this information and shall not be responsible for any errors or omissions which may be incorporated herein as a result. Stantec assumes no responsibility for data supplied in electronic format, and the recipient accepts full responsibility for verifying the accuracy and completeness of the data.

HUTT CITY
TE AWA KAIRANGI





Penguin and shorebird protection area: Whiorau Reserve

Project: Eastern Bays Shared Path

Map displayed in NZGD 2000 New Zealand Transverse Mercator coordinate system.

This document has been prepared based on information provided by others as cited in the data sources. Stantec has not verified the occuracy and/or completeness of this information and shall not be responsibility for any errors or omissions which may be incorporated herein as a result. Stantec assumes no responsibility for data supplied in electronic format, and the recipient accepts full responsibility for verifying the accuracy and completeness of the data.

0 25 50 100 Metre







Penguin and shorebird protection area: North of Bishops Park

Project: Eastern Bays Shared Path

Map displayed in NZGD 2000 New Zealand Transverse Mercator coordinate system.

This document has been prepared based on information provided by others as cited in the data sources. Stantec has not verified the occuracy and/or completeness of this information and shall not be responsible for any errors or

omissions which may be incorporated herein as a result. Stantec assumes no responsibility for data supplied in electronic format, and the recipient accepts full responsibility for verifying the accuracy and completeness of the data.

50 100 200 Metre







Penguin and shorebird protection area: HW Shortt Park

Project: Eastern Bays Shared Path

Map displayed in NZGD 2000 New Zealand Transverse Mercator coordinate system.

This document has been prepared based on information provided by others as cited in the data sources. Stantec has not verified the accuracy and/or completeness of this information and shall not be responsible for any errors or omissions which may be incorporated herein as a result. Stantec assumes no responsibility for data supplied in electronic format, and the recipient accepts full responsibility for verifying the accuracy and completeness of the data.

0 50 100 200





From: Esther Bennett
To: Anna McLellan

Cc: David Allen; Simon Cager (InTouch); Caroline Van Halderen.; Shannon Watson

Subject: RE: Eastern Bays Shared Path - follow-up actions to meeting of 9 November 2020 [BUD-LIVE.FID762079]

Date: Wednesday, 18 November 2020 3:23:03 PM

Attachments: image001.png

image002.png

Protection area overview(60743878.1).pdf

Penguin and shorebird protection area - North of Bishops Park(60743873.1).pdf
Penguin and shorebird protection area - HW Shortt Park(60743866.1).pdf
Penguin and shorebird protection area - Whiorau Reserve(60743860.1).pdf
Oystercatcher managed works zone - Sorrento Bay(60743855.1).pdf
Oystercatcher protection area - Sorrento Bay(60743847.1).pdf

Hi Anna,

Further to the below email, I attached an updated set of maps. These are:

- The map for a new oystercatcher protection area in Sorrento Bay, which is proposed in addition to the other three penguin and shorebird protection areas – this has arisen out of a discussion we had with John Cockrem earlier in the week and this will be incorporated into condition EM.1B and the other conditions as needed
- 2. The three maps for the penguin and shorebird protection areas in Whiorau Reserve, North of Bishops Park and HW Shortt Park these are the same as the ones provided on Friday, I only attach them again for ease of reference
- 3. An updated protection area overview, which shows the four protection areas; and
- 4. The map for the oystercatcher managed works zone in Sorrento Bay, which relates to proposed condition EM1C(c) below.

We also understand John and Roger have arranged to meet at the Project area in the next few weeks to walk the coastline and view the area.

Please let me know if you have any questions.

Nga mihi

Esther

ESTHER BENNETT | SENIOR ASSOCIATE | BUDDLE FINDLAY

Aon Centre, 1 Willis Street, PO Box 2694, Wellington 6140

P +64 4 499 4242 | DDI +64 4 462 0857 | M +64 27 490 6115

esther.bennett@buddlefindlay.com | www.buddlefindlay.com



Buddle Findlay produces a range of topical legal updates. If you would like to subscribe please click here

From: Esther Bennett

Sent: 13 November 2020 15:34

To: Anna McLellan < Anna. McLellan@gw.govt.nz>

Cc: David Allen < David. Allen @buddlefindlay.com >; Simon Cager

<Simon.Cager@huttcity.govt.nz>; Caroline Van Halderen,

<Caroline.VanHalderen@stantec.com>; Shannon Watson <shannon.watson@ghd.com>

Subject: Eastern Bays Shared Path - follow-up actions to meeting of 9 November 2020 [BUD-

Dear Anna

Please find below a response to the matters discussed on Monday.

The confirmed matters are:

- HCC's team has further considered the pest management provision. The lump sum approach
 that was suggested by Stephen as a means to avoid further arguments over time etc has been
 adopted. HCC has also recognised, despite its position that the original amount was sufficient,
 GWRC's desire to see the \$ increased. Part of the discussion at the meeting is what more
 would HCC be willing to do over and above the strict effects of the project. Condition
 EM.1B(a) will be changed to read "provide up to a maximum of \$60,000 for pest management"
- In relation to litter HCC proposes adding a new (c) to Condition EM.1B (an alternative option is to place it within Condition GC.7(j) but that is construction focussed) that reads "Will undertake a 6-monthly rubbish clean up along the shared path and adjacent beaches." Condition EM.1(e) requires a consequential change to read at the end "and Condition EM.1B(c)."
- Condition EM.9 will be changed to read "The HEP must address and/or include the following within the protection areas... (e) opportunities to enhance Little Penguin habitat including providing and maintaining at least 100 permanent nesting opportunities, including the provision of nest boxes, within the protection areas".
- Roger mentioned having dog signage should also be educational. HCC has no issue with that and such outcomes were intended through the design process. Signs are presently contained within condition LV.7 (k) with very broad parameters. HCC does not consider that specific wording changes are required and any detail provided should not reduce the effectiveness of the signs (often tied to simplicity and legibility) and the need for different signs in different places. Therefore care is required. But if GWRC requires actual specific reference then an advice note could be added to LV.7 that says "Any dog control signage developed under this condition should, as appropriate in the circumstances, include an explanation as to the ecological benefits of keeping dogs on lead. This may be in written or pictorial form."

The above matters will be changed in HCC's evidence. Alternatively, if the reporting officer wishes, they could be incorporated into the s 42A report version.

In relation to oystercatchers this is the subject of ongoing discussions between John and Roger. We understand that Roger is getting into the detail and he and John have discussed a joint site visit. HCC is happy for that to occur and we understand that John and Roger are organising it now. Presently (and subject to further discussions) HCC's position is:

- John Cockrem has completed an oystercatcher nesting survey and found one oystercatcher nest on the offshore rocks (outside the project footprint) between Sorrento Bay and Lowry Bay.
- HCC's position (relying on John) is:
 - The protection area plans previously provided were poorly explained. Attached are new versions which do not differentiate between the areas (penguin/shorebirds) as these were, following John's site visit, not accurate of the current, nor intended state of those areas.
 - The protection areas provide 21,900 m² of fenced off habitat for foreshore birds, including oystercatchers. That reduces the effect of the project (in John's opinion) on oystercatchers to no more than minor.
 - But John is very keen to also have part of the beach alongside the Bishops Park protection area dog excluded for 6 months (August – January inclusive). Part of the

discussion at the meeting is what more would HCC be willing to do over and above the strict effects of the project. While dog exclusion requires a bylaw to be implemented which is a separate statutory process HCC is willing to commit - through a condition - to seeking such an outcome BUT it cannot guarantee the outcome of that process.

- Therefore, in relation to oystercatchers (and seabirds more generally) HCC presently proposes (but will update you next week if there are developments from discussions):
 - That the attached protection area plans replace those provided on 22 October 2020.
 - That condition EM.9(c) be tweaked to read after revegetation "or maintenance of vegetation free areas in accordance with (f)". This is needed to ensure that areas are identified and kept appropriately open for foreshore birds (including oystercatchers).
 - To add a new provision EM.1B(d) that the Consent Holder must "within six months of the commencement of consent initiate the required statutory process to exclude dogs for the months of August to January inclusive each year from the foreshore and beach area of Robinson Bay abutting the North of Bishop Park protection area and running for the same length, as shown in Appendix 1."
 - A new condition EM.1C(c) that reads "If the oystercatcher nest located off the point between Sorrento Bay and Lowry Bay has resulted in oystercatcher chicks being raised no Construction Works shall be undertaken between the southern end of Howard Road to the northern Lowry Bay Boatshed in the months of December and January."

We hope the above address GWRC's outstanding concerns and we look forward to hearing back from you.

Have a great weekend.

Nga mihi

Esther

ESTHER BENNETT | SENIOR ASSOCIATE | BUDDLE FINDLAY

Aon Centre, 1 Willis Street, PO Box 2694, Wellington 6140

P +64 4 499 4242 | DDI +64 4 462 0857 | M +64 27 490 6115

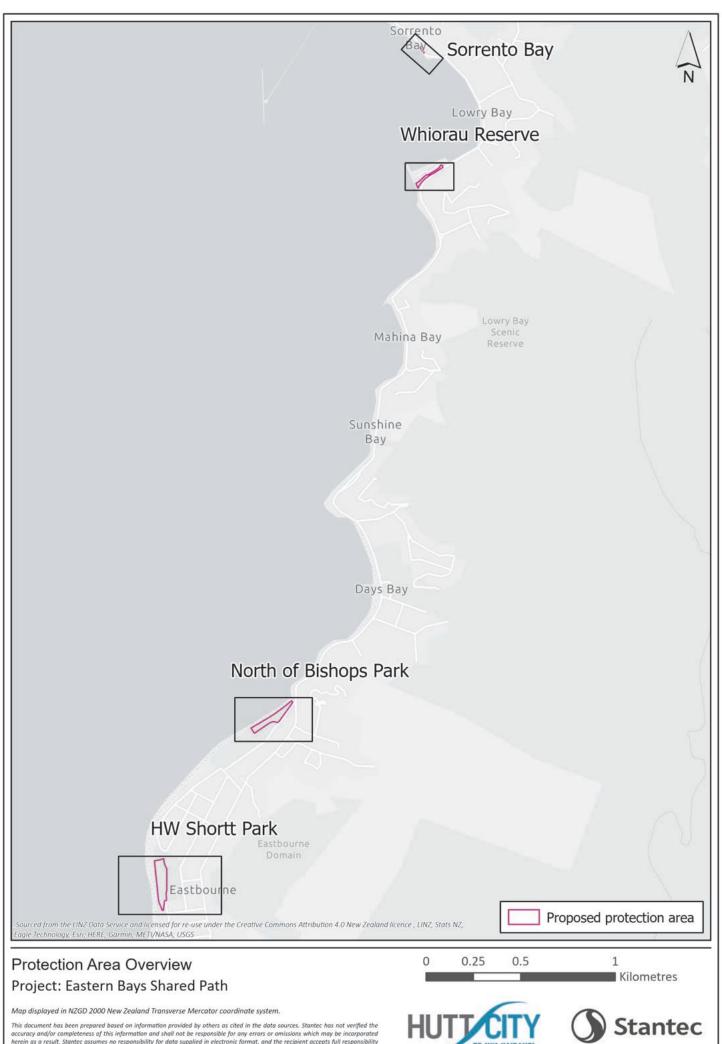
esther.bennett@buddlefindlay.com | www.buddlefindlay.com



Buddle Findlay produces a range of topical legal updates. If you would like to subscribe please click here

This email (including any attachments) is confidential and contains information which may be subject to legal privilege. If you have received this email in error, you may not read, use, copy, or distribute any part of it or disclose its content or existence. Please notify the sender immediately and delete all copies of this email, including any attachments, from your system.

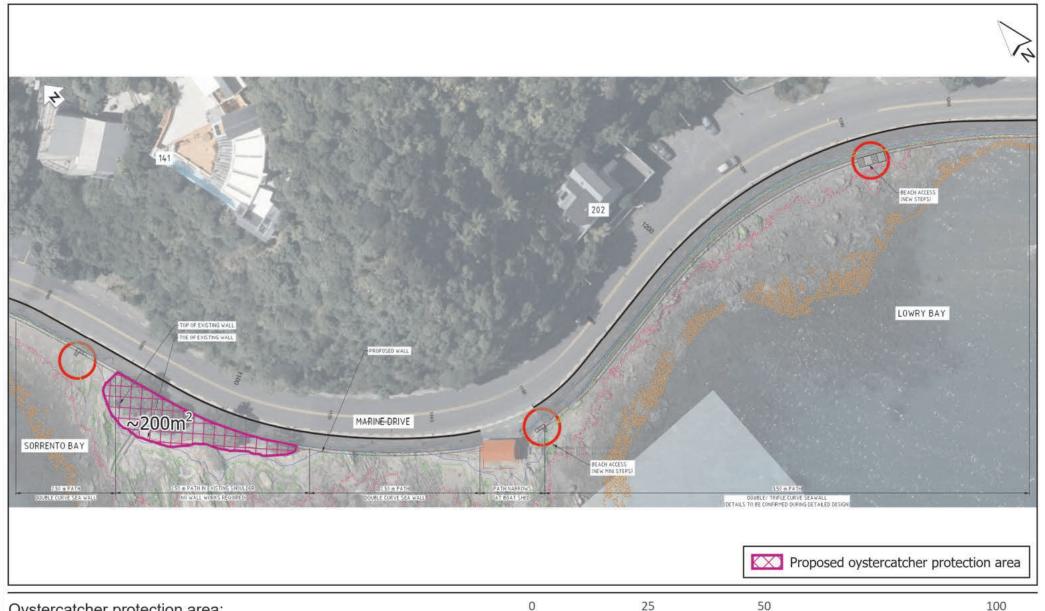
This e-mail has been scanned for viruses



This document has been prepared based on information provided by others as cited in the data sources. Stantec has not verified the accuracy and/or completeness of this information and shall not be responsible for any errors or amissions which may be incorporated herein as a result. Stantec assumes no responsibility for data supplied in electronic format, and the recipient accepts full responsibility for verifying the accuracy and completeness of the data.







Oystercatcher protection area: Sorrento Bay

Project: Eastern Bays Shared Path

Map displayed in NZGD 2000 New Zealand Transverse Mercator coordinate system.

This document has been prepared based on information provided by others as cited in the data sources. Stantec has not verified the accuracy and/or completeness of this information and shall not be responsible for any errors or omissions which may be incorporated herein as a result. Stantec assumes no responsibility for data supplied in electronic format, and the recipient accepts full responsibility for verifying the accuracy and completeness of the data.









Oystercatcher managed works zone

Project: Eastern Bays Shared Path

200 50 100







Map displayed in NZGD 2000 New Zealand Transverse Mercator coordinate system.

This document has been prepared based on information provided by others as cited in the data sources. Stantec has not verified the occuracy and/or completeness of this information and shall not be responsible for any errors or omissions which may be incorporated herein as a result. Stantec assumes no responsibility for data supplied in electronic format, and the recipient accepts full responsibility for verifying the accuracy and completeness of the data.