Key Native Ecosystem Plan for Rewanui

2019-2024







Contents

1. Purpose	1
2. Policy Context	1
3. The Key Native Ecosystem Programme	2
4. Rewanui Key Native Ecosystem site	3
5. Parties involved	3
6. Ecological values	4
7. Threats to ecological values at the KNE site	7
8. Vision and objectives	10
9. Operational activities	10
10.Operational delivery schedule	12
11.Funding contributions	13
12.Future opportunities	13
Appendix 1: Site maps	14
Appendix 2: Nationally threatened species list	18
Appendix 3: Regionally threatened plant species list	19
References	20

1. Purpose

The purpose of the five-year Key Native Ecosystem (KNE) Operational Plan for Rewanui KNE site is to:

- Identify the parties involved
- Summarise the ecological values and identify the threats to those values
- Outline the objectives to improve ecological condition
- Describe operational activities (eg, ecological weed control) that will be undertaken, who will undertake the activities and the allocated budget

KNE Operational Plans are reviewed every five years to ensure the activities undertaken to protect and restore the KNE site are informed by experience and improved knowledge about the site.

This KNE Operational Plan is aligned to key policy documents that are outlined below (in Section 2).

2. Policy Context

Regional councils have responsibility for maintaining indigenous biodiversity, as well as protecting significant vegetation and habitats of threatened species, under the Resource Management Act 1991 (RMA)¹.

Plans and Strategies that guide the delivery of the KNE Programme are:

Greater Wellington Long Term Plan

The Long Term Plan (2018-2028)² outlines the long term direction of the Greater Wellington Regional Council (Greater Wellington) and includes information on all our major projects, activities and programmes for the next 10 years and how they will be paid for. This document outlines that Greater Wellington will actively manage selected high value biodiversity sites. Most of this work is undertaken as part of the KNE Programme.

Proposed Natural Resources Plan

The Proposed Natural Resources Plan (PNRP) provides the high level strategic framework which sets out how Greater Wellington, mana whenua partners and the community work together and includes:

- Guiding Principles that underpin the overall management approach of the plan (eg, Kaitiakitanga)
- Sites with significant indigenous biodiversity values
- Sites of significance to mana whenua (refer Schedules B, C, Schedule D)

Greater Wellington Biodiversity Strategy

The Greater Wellington Biodiversity Strategy³ (the Strategy) is an internal document that sets a framework that guides how Greater Wellington protects and manages biodiversity in the Wellington region to work towards the Vision.

Vision Healthy ecosystems thrive in the Wellington region and provide habitat for native biodiversity

The Strategy provides a common focus across Greater Wellington's departments and guides activities relating to biodiversity. The Vision is underpinned by four operating principles and three strategic goals. Goal One drives the delivery of the KNE Programme.

Goal One

Areas of high biodiversity value are protected or restored

3. The Key Native Ecosystem Programme

The KNE Programme is a voluntary programme of work. There is no statutory obligation for Greater Wellington to do this work. Greater Wellington invites selected landowners to discuss whether they would like to be involved in the programme. When work is done on private land, it is at the discretion of landowners, and their involvement in the programme is entirely voluntary. Involvement may just mean allowing work to be undertaken on that land.

The programme seeks to protect some of the best examples of original (pre-human) ecosystem types in the Wellington region by managing, reducing, or removing threats to their ecological values. Sites with the highest biodiversity values have been identified and prioritised for management. Sites are identified as of high biodiversity value for the purposes of the KNE Programme by applying the four ecological significance criteria described below.

Representativeness	Rarity/ distinctiveness	Diversity	Ecological context
The extent to which ecosystems and habitats represent those that were once typical in the region but are no longer common place	Whether ecosystems contain Threatened/At Risk species, or species at their geographic limit, or whether rare or uncommon ecosystems are present	The levels of natural ecosystem diversity present, ie, two or more original ecosystem types present	Whether the site provides important core habitat, has high species diversity, or includes an ecosystem identified as a national priority for protection

A site must be identified as ecologically significant using the above criteria and be considered "sustainable" for management in order to be considered for inclusion in the KNE Programme. "Sustainable" for the purposes of the KNE Programme is defined as: a site where the key ecological processes remain intact or continue to influence the site and resilience of the ecosystem is likely under some realistic level of management.

KNE sites can be located on private or publicly owned land. However, land managed by the Department of Conservation (DOC) is generally excluded from this programme.

KNE sites are managed in accordance with five-year KNE plans prepared by Greater Wellington's Biodiversity department. Greater Wellington works with the landowners, mana whenua and other operational delivery providers to achieve mutually beneficial goals.

4. Rewanui Key Native Ecosystem site

The Rewanui KNE site (188 ha) is located 21 km east of Masterton on the Masterton-Castlepoint Road in Rewanui Forest Park (formerly part of Rewanui Farm) and owned by the Montfort Trimble Foundation⁴. See Appendix 1, Map 1 for the KNE boundary.

The KNE site contains mainly primary and regenerating native forest, though on the south-east facing hillslopes there is also retired farmland, alluvial terraces and gullies. Areas of mixed exotic forest with a secondary native forest understorey, and cut-over exotic forest with regenerating and planted secondary native forest make up the remainder.

The KNE site covers some of the largest, most well-protected and intact examples of the original totara-titoki forest type thought to have occurred in this area, making it one of the most valuable examples of original indigenous forest remaining in the ecological district⁵. It is estimated that as little as 2% (or 2,200 ha) of this forest type, most of it in a modified state, now remains in the region⁶.

5. Parties involved

5.1 Landowner(s)/Land Manager

The whole of the Rewanui Forest Park which the Rewanui KNE site is part of is owned by the Montfort Trimble Foundation (MTF), a charitable trust. MTF was set up in 2004 under government legislation and with cooperation from Masterton District Council (MDC). Land was purchased with funds from the will of Montfort Trimble, who died in 1940 and was an advocate of public afforestation and native forest conservation. An initial purchase of 127 ha of exotic forestry north of Masterton soon led to the purchase of the 327 ha Rewanui farm property, which contained significant areas of remnant and regenerating native forest. The MTF manages this area in accordance with their overall vision of growing trees for the educational, economic and aesthetic benefit of the public. The purchase of the Rewanui farm property with its areas of native forest was based on the MTF's desire to protect and enhance native forest, as well as public afforestation.

5.2 Operational delivery

Within Greater Wellington, the Biodiversity, Biosecurity and Land Management departments are responsible for delivering the KNE operational plan. The Biodiversity department is the overarching lead department for Greater Wellington on the coordination of biodiversity management activities and advice within the KNE site. The Biosecurity department coordinates and carries out pest control activities. The Land Management department plans and advises on sustainable land use, soil conservation and water quality. Although not active within the KNE boundary, they have active Farm Environment Plans on several surrounding farms.

Management partners are those that fund or have an active role in the implementation of the KNE plan or the management of the site. The MTF landowners are management partners. Their management activities, conducted across the whole Rewanui Forest Park, align well with the biodiversity management objectives in this KNE plan. These management activities include conserving and enhancing existing native forest and amenity planting and maintenance. Seasonal pest control and weed control in the amenity and plantation forestry benefits the native forest areas by reducing pests across the landscape and reducing reinvasion. The production and maintenance of exotic forest for economic purposes which both funds their activities and is part of their core business is the other major management activity in place.

5.3 Stakeholders

MDC is a stakeholder as they were appointed by the MTF after its inception to initially act on their behalf and in general oversee their activities. MDC is involved with appointing some of the committee members of MTF and supporting them in their plans and aspirations.

6. Ecological values

This section describes the various ecological components and attributes that make the KNE site important. These factors determine the site's value at a regional scale and how managing it contributes to the maintenance of regional biodiversity.

Designation level	Type of designation	
Regional	Parts of the KNE site are scheduled under Greater Wellington's proposed Natural Resources Plan (PNRP) as:	
	 A river with significant indigenous biodiversity values for threatened or at risk fish species: Whareama River and all tributaries (Schedule F1c) 	
District	Most of the KNE site is listed in DOC's Eastern Wairarapa Ecological District Recommended Areas for Protection:	
	 Rewanui and Rorokoko Gorge Bush (RAP16)⁷ 	

6.1 Ecological designations

6.2 Ecological significance

The Rewanui KNE site is considered to be of regional significance/importance because:

- It contains highly **representative** ecosystems that were once typical or commonplace in the region
- It contains ecological features that are **rare or distinctive** in the region, and has a high species diversity
- Its ecological context is valuable at the landscape scale as it contains a significantly large area of primary and secondary native forest, occupies a wide altitudinal range and is in a wider landscape of large albeit scattered areas of remnant and regenerating native forest

Representativeness

The Threatened Environment Classification⁸ indicates approximately a quarter of the KNE site is ranked as Acutely Threatened, having less than 10% of its indigenous vegetation cover remaining on a national scale⁹. The remainder of the site is listed as Critically Underprotected, with no more than 30% of its indigenous vegetation cover remaining on a national scale, and only 10% of that protected. See Appendix 1, Map 2.

The classification of pre-human forest vegetation indicates the site would have comprised podocarp/broadleaved forest dominated by tōtara (*Podocarpus totara*) and tītoki (*Alectryon excelsus*) (MF1 forest type), with the main ecosystem drivers being temperature and moisture¹⁰. The Wellington region is thought to have contained over 122,000 ha of this forest type prior to human habitation, but now as little as 2,200 ha or 2% remain in the region, all of which is in a modified state¹¹. The KNE site is considered one of the largest and most intact albeit modified examples of the original tōtara-tītoki forest cover in the region.

Rarity/distinctiveness

The KNE site provides important seasonal or core habitat for threatened species and is known to support a number of plants and animals listed in New Zealand's national threat classification system¹², being two plant, one bird and one gecko species. The KNE site also contains four regionally-threatened plant species, and several locally uncommon plant species¹³ thereby making it important regionally and locally for rare or distinctive plant species. See Appendix 2 for nationally threatened species and Appendix 3 for regionally threatened plant species.

Ecological context

The KNE site is one of the largest and most intact areas of remnant and regenerating forest in the Eastern Wairarapa Ecological District¹⁴. It forms a valuable part of a mosaic of native forest in this area of the eastern Wairarapa hill country along with forest at nearby Kahuiti, Rorokoko, Sulphur Wells, Tinui Taipos and Rewa Bush Conservation Area.

6.3 Ecological features

For ease of description and management, the site has been divided into two operational areas, A and B. See Appendix 1, Map 3 and Appendix 2, Tables 4 and 5.

Habitats and vegetation

The forest canopy of the remnant and regenerating forest is today dominated by rewarewa (*Knightia excelsa*), kānuka (*Kunzea ericoides*), ngaio (*Myoporum laetum*) and tītoki. The area was historically logged for trees such as tōtara and mātai (*Prumnopitys taxifolia*) but occasional specimens of these species are still present along with other emergent species such as rimu (*Dacrydium cupressinum*), kahikatea (*Dacrycarpus dacrydioides*), hīnau (*Elaeocarpus dentatus*), tawa (*Beilschemeidia tawa*) and pukatea (*Laurelia novae-zelandiae*).

Subcanopy species include lacebark or houhere (*Hoheria sexstylosa*), kōwhai (*Sophora microphylla*), tarata (*Pittosporum eugenioides*), māhoe (*Melicytus ramiflorus*), ribbonwood or mānatu (*Plagianthus regius*), five-finger or whauwhaupaku (*Pseudopanax arboreus*), kaikōmako (*Pennantia corymbosa*) and pōkākā (*Elaeocarpus hookeianus*).

Seven orchid species have been recorded (including *Pterostylis banksii* and *Earina autumnalis*) along with 34 fern and 64 dicotyledonous tree and shrub species¹⁵.

Within part of operational area A the under-story is still being grazed and as a result, contains higher densities of unpalatable species such as ongaonga (*Urtica ferox*). In the areas retired from grazing the understory is regenerating into a more diverse species mix with kawakawa (*Piper excelsum*), māhoe (*Melicytus ramiflorus*) and poroporo (*Solanum laciniatum* and *S. aviculare*) being more prevalent.

Species

Plants¹⁶

The KNE site contains two threatened plant species, the mistletoe *Tupeia antarctica* and poroporo or *Solanum aviuclare*. The threat status for both is At Risk-Declining. There are three regionally-threatened plant species: *Botrychium biforme* (parsley fern; gradual decline), *Myosotis spathulata* (data deficient) and another mistletoe *lleostylus micranthus* (gradual decline). *Tupeia antarctica* is additionally ranked regionally as critical.

Several species found here are locally uncommon such as small maidenhair fern (*Adiantum diaphanum*), small-leaved milk tree (*Streblus heterophyllus*), *Coprosma rubra* and *Fuchsia perscandens*. The KNE site is also notable for two naturally-occurring native hybrids; a *Myrsine divaricata x Myrsine australis* hybrid and a *Coprosma propinqua x Coprosma robusta* hybrid.

Birds

New Zealand falcon or kārearea (*Falco novaeseelandiae*) were recorded in 2008 and 2009¹⁷. The KNE site provides seasonal or core habitat for this species, which is classified as Threatened Nationally-Vulnerable. The KNE site provides seasonal or core habitat for a range of more common forest birds including tūī (*Prosthemadera novaeseelandiae*), bellbird (*Anthornis melanura*), fantail or pīwakawaka (*Rhipidua fulginosa*), morepork (*Ninox novaeseelandiae*), silvereye (*Zosterops lateralis*), kererū (*Hemiphaga novaeseelandiae*), grey warbler (*Gerygone igata*) and Australasian harrier (*Circus approximans*).

Reptiles

The KNE site is core habitat for the threatened barking gecko (*Naultinus punctatus*; threat status At Risk-Declining). It also contains Raukawa gecko (*Woodworthia maculata*) and northern grass skink (*Oligosoma polychroma*). While not recorded onsite, the ngahere gecko (*Mokopirirakau* 'southern North Island') may also be present, given it has been recorded in other similar areas in the Wairarapa¹⁸.

Mammals

There are records of NZ long-tailed bat (*Chalinolobus tuberculatus*) less than 10 km away at the Sulphur Wells KNE site and Bowlands Farm, both of which have similar forest types to the Rewanui KNE site. As the KNE site contains suitable habitat for this species they could be present, so if resources allow, a presence/absence survey could be carried out by Greater Wellington.

7. Threats to ecological values at the KNE site

Ecological values can be threatened by human activities, and by introduced animals and plants that change ecosystem dynamics. The key to protecting and restoring biodiversity as part of the KNE Programme is to manage threats to the ecological values at each KNE site.

7.1 Key threats

The Rewanui KNE site has been modified over time by selective logging, fire, clearance of surrounding vegetation, pest animals and stock grazing. Today the primary threats to the KNE site are considered to be pest animals, and to a lesser extent pest plants, stock grazing, public access and changing land use.

Pest animals such as possums (*Trichosurus vulpecula*), mustelids (*Mustela* spp.), rodents (rats (*Rattus rattus* and *R. norvegicus*) and mice (*Mus musculus*)), hedgehogs (*Erinaceus europaeus*) and feral cats (*Felis catus*) are present and are damaging native vegetation and/or preying on native animals. Red deer (*Cervus* elaphus), fallow deer (*Dama dama*) and pigs (*Sus scrofa*) are present across the landscape and can impact ecological values or functions in the KNE site.

Possum numbers are currently low due to control work undertaken by OSPRI under their TBfree New Zealand programme. Other pest animals such as rats were at high densities prior to control commencing in 2006 but the last monitoring event in 2011 showed numbers were at acceptable levels under the current control regime¹⁹.

To fulfill one of MTF's objectives around providing viable timber sources for the public good, various native and exotic species are being planted and trialed in operational areas A and B. Some exotic species may have the potential to become problem weeds in the future. Furthermore, some native species (eg, pūriri (*Vitex lucens*) and karaka (*Corynocarpus laevigatus*)) are not naturally present in the local environment and their presence could alter existing forest composition if allowed to seed and spread.

Prior to being purchased by the MTF, the wider Forest Park was a working farm. As part of their long term plans significant areas are still maintained for grazing and cropping because leasing these areas is a valuable source of income. Most of the areas

of forest inside the KNE site boundary have been fenced and retired from grazing apart from a small corner on the eastern extremity of operational area A, which will likely be retired by MTF in the future²⁰. Stock incursions into protected areas are a minor but ongoing threat.

While the key threats discussed in this section are recognised as the most significant, a number of other threats to the KNE site's values have also been identified. Table 1 presents a summary of all known threats to the Rewanui KNE site (including those discussed above), detailing which operational areas they affect, how each threat impacts on ecological values, and whether they will be addressed by operational activities.

The codes alongside each threat correspond to activities listed in the operational delivery schedule (Table 2), and are used to ensure that actions taken are targeted to specific threats. A map of operational areas can be found in Appendix 1 (see Map 3).

Threat code	Threat and impact on biodiversity in the KNE site	Operational area/location	
Ecological we	eds		
EW-1	Ground covering ecological weeds smother and displace native vegetation, inhibit indigenous regeneration and alter vegetation structure and composition. Key weed species include periwinkle (<i>Vinca major</i>) and pampas (<i>Cortaderia selloana</i>).	Entire KNE site	
EW-2	Woody weed species displace native vegetation, inhibit indigenous regeneration, and alter vegetation structure and composition. Key woody weed species include common barberry (<i>Berberis glaucocarpa</i>), elderberry (<i>Sambucus nigra</i>), cotoneaster (<i>Cotoneaster glaucophyllus</i>), broom (<i>Cystisus scoparius</i>) and sweet briar (<i>Rosa rubiginosa</i>).	Entire KNE site	
EW-3	Climbing weeds smother and displace native vegetation often causing canopy collapse, inhibit indigenous regeneration, and alter vegetation structure and composition. Key climbing weed species include old man's beard (<i>Clematis vitalba</i>).	Entire KNE site	
Pest animals			
PA-1	Possums (<i>Trichosurus vulpecula</i>) browse palatable canopy vegetation until it can no longer recover ^{21,22} . This destroys the forest's structure, diversity and function. Possums may also prey on native birds ²³ and invertebrates.	Entire KNE site	
PA-2	Rats (<i>Rattus</i> spp.) browse native fruit, seeds and vegetation. They compete with native fauna for food and can reduce forest regeneration. They also prey on invertebrates, lizards and native birds ^{24,25} .	Entire KNE site	
PA-3	Mustelids (stoats ^{26,27} (<i>Mustela erminea</i>), ferrets ^{28,29} (<i>M. furo</i>) and weasels ^{30,31} (<i>M. nivalis</i>)) prey on native birds, lizards and invertebrates, reducing their breeding success and potentially causing local extinctions.	Entire KNE site	

Table 1: Summary of all threats to ecological values present at the Rewanui KNE site

Threat code	Threat and impact on biodiversity in the KNE site	Operational area/location
PA-4	Feral and domestic cats (<i>Felis catus</i>) prey on native birds ³² , lizards ³³ and invertebrates ³⁴ , reducing native fauna breeding success and potentially causing local extinctions ³⁵ .	Entire KNE site
PA-5	Hedgehogs (<i>Erinaceus europaeus</i>) prey on native invertebrates ³⁶ , lizards ³⁷ and the eggs ³⁸ and chicks of ground-nesting birds ³⁹ .	Entire KNE site
PA-6*	House mice (<i>Mus musculus</i>) browse native fruit, seeds and vegetation and prey on invertebrates. They compete with native fauna for food and can reduce forest regeneration. They also prey on invertebrates, lizards and small birds' eggs and nestlings ^{40,41} .	Entire KNE site
PA-7*	Rabbits (<i>Oryctolagus cuniculus</i>) and hares (<i>Lepus europaeus</i>) graze on palatable native vegetation and prevent natural regeneration in some environments ⁴² . Both hares and rabbits can penetrate into forest areas to browse native seedlings.	Entire KNE site
PA-8*	Red deer (<i>Cervus elaphus</i>) and fallow deer (<i>Dama dama</i>) browse the forest understory and can significantly change vegetation composition by preferential browsing and preventing regeneration ^{43,44,45} .	Entire KNE site
PA-9*	Feral pigs (<i>Sus scrofa</i>) root up the soil and eat roots, invertebrates, seeds and native plants preventing forest regeneration ⁴⁶ .	Entire KNE site
Human activi	ties	
HA-1*	Agricultural practices, particularly grazing livestock can result in pugging soils, grazing native vegetation inhibiting regeneration, wildlife disturbance and increasing nutrient content of soils and watercourses ⁴⁷ .	Area A
HA-2*	Recreational use such as tramping, mountain biking and horse riding can cause damage and disturbance of the native ecosystem. It can also disturb native fauna and introduce ecological weeds.	Entire KNE site
HA-3*	Harvesting of plantation forestry on adjoining land parcels to the KNE site have the potential to cause habitat loss or degradation, disturb native wildlife, damage boundary fencing and increase sediment load in watercourses via surface run-off during harvesting operations.	Entire KNE site
HA-4*	Poor water quality affects a range of species in waterways. High nutrient levels and contaminants within watercourses are often caused by upstream land management practices and pollution events including development practices, forestry and agricultural practices, road run-off and storm water entering the watercourse, and septic tank leakages.	Entire KNE site
Other threats		
OT-1*	Edge effects affect forest remnants by changing environmental conditions (eg, soil moisture or temperature levels), changing physical environment (eg, different plant assemblages compared to the interior) and changing species interactions (eg, increased predation by invasive species) ^{48,49,50} .	Entire KNE site

*Threats marked with an asterisk are not addressed by actions in the operational plan

8. Vision and objectives

8.1 Vision

The protection and enhancement of the native bush remnants and its rare flora and fauna, and the Forest Park is utilised fully for its recreational, educational and science opportunities.

8.2 Objectives

Objectives help to ensure that operational activities carried out are actually contributing to improvements in the ecological condition of the site.

The following objectives will guide the operational activities at the Rewanui KNE site.

- 1. Work alongside the Trust to protect and enhance the unique ecological values
- 2. Support the Trust to raise community awareness and visitation of the ecological values and other opportunities at the forest park

9. Operational activities

Operational activities are targeted to work towards the objectives above (Section 8) by responding to the threats outlined in Section 7. The broad approach to operational activities is described briefly below, and specific actions, with budget figures attached, are set out in the operational delivery schedule (Table 2).

It is important to note that not all threats identified in Section 7 can be adequately addressed. This can be for a number of reasons including financial, legal, or capacity restrictions.

9.1 Ecological weed control

The aim of weed control is to reduce the density and distribution of ecological weeds so to improve the structure and function of native plant communities. Weed control operations will focus on the ecological weed species across the KNE site known to be impacting on these factors, namely elderberry, sweet briar, common barberry and old man's beard.

While a threat, pest plants are currently considered a relatively minor issue. A weed survey undertaken in 2006⁵¹ showed low densities of ecological weeds in the forest areas. Species present included sweet briar (*Rosa rubiginosa*), elderberry (*Sambucus nigra*), common barberry (*Berberis glaucocarpa*), cotoneaster (*Cotoneaster glaucophyllus*) and broom (*Cystisus scoparius*). Patches of the invasive climber old man's beard (*Clematis vitalba*) are scattered in areas of road reserve on the eastern edge of the KNE site in operational area B. The invasive groundcover French honeysuckle (*Hedysarum coronarium*) is also present in this area. Several species present around the old Rewanui homestead (near operational area A) such as holly (*Ilex aquifolium*) and periwinkle (*Vinca major*) are localised to that area.

Various weed control work has been done by MTF in the past and will continue to be ongoing. This work aligns well with the biodiversity management objectives in this plan.

Survey and control work will be carried out on old man's beard in operational area B (See Appendix 1, Map 3 for operational areas) by Greater Wellington's Biosecurity department annually. Control of the infestation of French honeysuckle (*Hedysarum coronarium*) on road reserve will be investigated with MDC to assess feasibility and a shared response. Ecological weeds identified at the Rewanui homestead such as periwinkle near operational area A will be monitored by Greater Wellington's Biodiversity and Biosecurity departments. If they are found to be spreading into high value areas within the KNE site these weed species will be contained.

Following on from the 2006 weed survey, Greater Wellington completed a woody weed control programme in 2007/08 targeting elderberry and sweet briar across the property. As resources and progress on other work allows, the sites where this control work was previously undertaken will be revisited annually, initially for re-survey for woody weeds and subsequently for control where weeds are identified. Areas likely to have weed incursions across both operational areas will also be targeted for survey and control. Greater Wellington's Biosecurity department will undertake this work on an annual basis and will continue to target elderberry, sweet briar, common barberry plus additional species where found including cotoneaster, pampas and broom as resources allow. If other previously unrecorded or new species are found during this work their control will be prioritised according to their perceived threat level to the KNE site's values.

9.2 Pest animal control

Pest animal control is considered critical to protecting the identified values present and achieving the two objectives for this KNE site.

A best practice multi-species approach to animal pest control⁵² is currently in place with a network of 78 control locations across the KNE site (See Appendix 1, Map 4 for pest animal control locations). Each control location contains a Sentry bait-station, DOC250 kill-trap and a Timms kill-trap targeting possums, mustelids, feral cats, rodents and hedgehogs. These are serviced on a monthly basis by Greater Wellington's Biosecurity department.

MTF employ a contractor in spring and summer to service additional Philproof bait stations containing Pindone bait for possum and rodent control across the KNE site and this is expected to be ongoing.

MTF and its farm lessee control feral deer and pigs by shooting on an ad hoc basis.

9.3 Community awareness

Greater Wellington will actively support the Trust's biodiversity-related objectives by sharing information, attending meetings and events as required, and in general promoting Rewanui Forest Park as an important protected area for biodiversity and recreation in the region.

10. Operational delivery schedule

The operational delivery schedule shows the actions planned to achieve the stated objectives for the Rewanui KNE site, and their timing and cost over the five-year period from 1 July 2019 to 30 June 2024. The budget is <u>indicative only</u> and subject to change. A map of operational areas can be found in Appendix 1 (see Map 3).

Objective	Threat	Activity	Operational area	Delivery	Description/detail	Target	Annual resourcing
1, 2	EW-1 EW-2 EW-3	Ecological weed control	Entire KNE site	GWRC Biosecurity department	Targeted woody weed survey and control across the entire KNE site, prioritising previous control sites Targeted survey and control of old man's beard in operational area A and B Monitoring (and control if necessary) of ecological pest plants at Rewanui homestead	All surveyed woody weeds are eradicated or under control within 5 years Reduction in the distribution of old man's beard and no new invasions elsewhere in the KNE site No new infestations of weeds within the Rewanui homestead	\$2,000
1, 2	PA-1 – 5	Pest animal control	Entire KNE site	GWRC Biosecurity department	Service bait station and predator kill- trap network on a monthly basis	Possums <5% RTC* Rats <10% TTI**	\$8,600
						Total	\$10,600

*RTC = Residual Trap Catch. The control regime has been designed to control possums to this level but monitoring will not be undertaken. Experience in the use of this control method indicates this target will be met

**TTI = Tracking Tunnel Index. The control regime has been designed to control rats/mustelids to this level but monitoring will not be undertaken. Experience in the use of this control method indicates this target will be met

11. Funding contributions

11.1 Budget allocated by Greater Wellington

The budget is indicative only and subject to change.

Management activity	Timetable and resourcing				
	2019/20	2020/21	2021/2022	2022/23	2023/24
Ecological weed control	\$2,000	\$2,000	\$2,000	\$2,000	\$2,000
Pest animal control	\$8,600	\$7,500	\$7,500	\$7,500	\$7,500
Total	\$10,600	\$9,500	\$9,500	\$9,500	\$9,500

Table 3: Greater Wellington allocated budget for the Rewanui KNE site

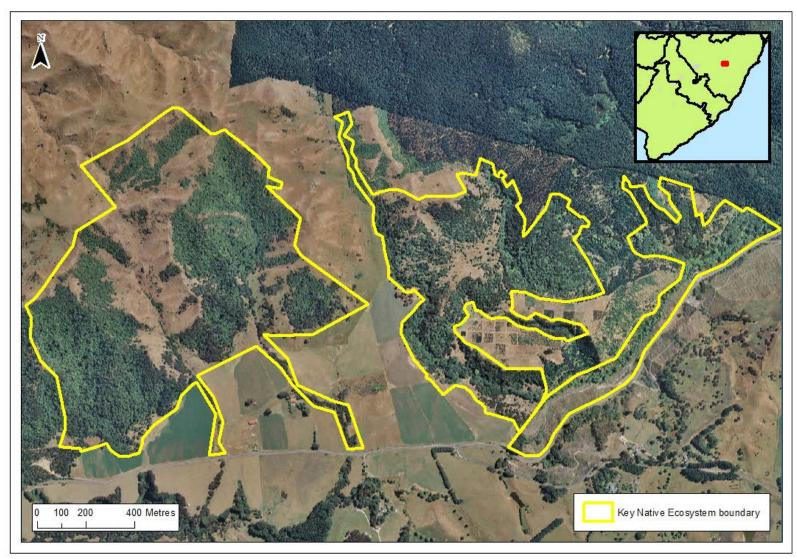
12. Future opportunities

12.1 Community group or volunteer opportunities

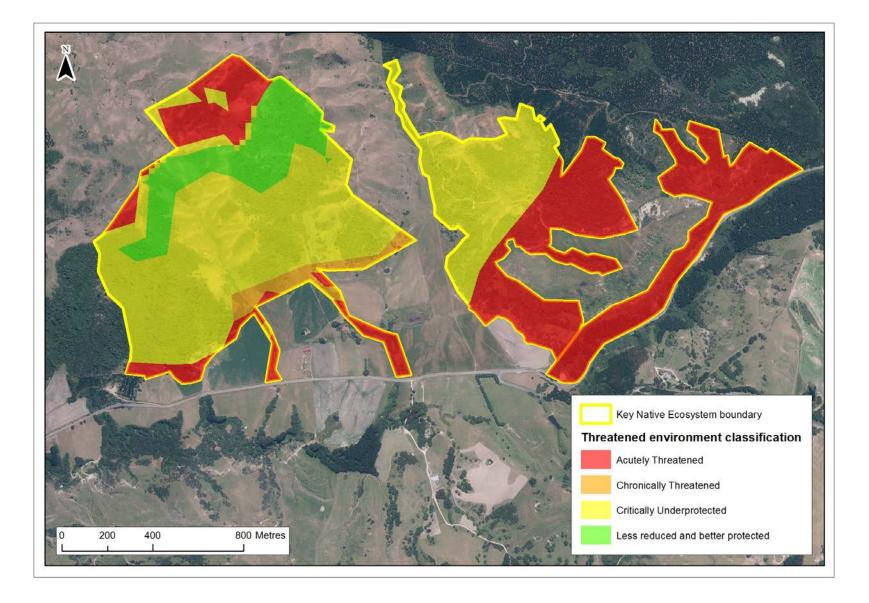
It is recommended that the fenced section of native forest on the eastern edge of operational area A will be fenced and retired in the short term. Greater Wellington's Biodiversity department will advocate for and support this in principle with the Trust.

Due to its size, diversity and proximity to Masterton, Rewanui Forest Park has significant potential for increased community involvement, and the Trust acknowledge this. Greater Wellington supports any appropriate, sustainable community use including increased recreational opportunities, education and school involvement and community partnerships.

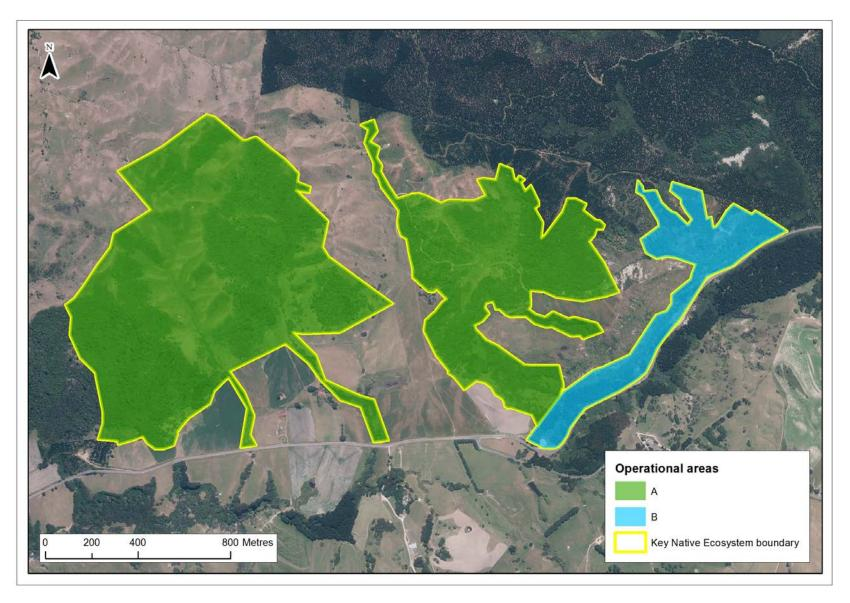
Appendix 1: Site maps



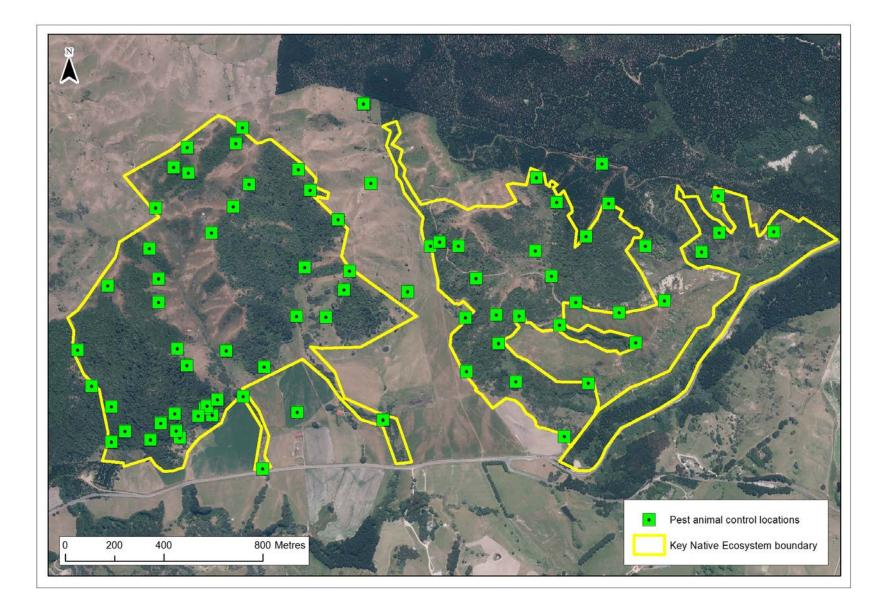
Map 1: The Rewanui KNE site boundary



Map 2: Land Environment New Zealand threat classifications



Map 3: Operational areas



Map 4: Pest animal control network

Appendix 2: Nationally threatened species list

The New Zealand Threat Classification System lists species according to their threat of extinction. The status of each species group (plants, reptiles, etc) is assessed over a five-year cycle⁵³. Species are regarded as Threatened if they are classified as Nationally Critical, Nationally Endangered or Nationally Vulnerable. They are regarded as At Risk if they are classified as Declining, Recovering, Relict or Naturally Uncommon. The following table lists Threatened and At Risk species that are resident in, or regular visitors to, the Rewanui KNE site.

Scientific name	Common name	Threat status	Observation
Plants(vascular) ⁵⁴			
Solanum aviculare	Poroporo	At Risk - Declining	Enright et al. 2014 ⁵⁵
Tupeia antarctica	White mistletoe; pirita	At Risk - Declining	Enright et al. 2014
Birds ⁵⁶			
Falco novaezeelandiae	NZ falcon; kārearea	Nationally Vulnerable	Fea et al 2011 ⁵⁷
Reptiles ⁵⁸	-	-	-
Naultinus punctatus	Barking gecko	At Risk - Declining	Fea et al. 2011

Appendix 3: Regionally threatened plant species list

The following table lists regionally threatened species that have been recorded in the Rewanui KNE site. Native plant species have been identified in the Plant Conservation Strategy, Wellington Conservancy 2004-2010⁵⁹.

Scientific name Common name		Threat status	Observation
Plants			
Botrychium biforme	Fine-leaved parsley fern	Gradual decline	Enright et al. 2014 ⁶⁰
lleostylus micranthus	Green mistletoe; pirita	Gradual decline	Enright et al. 2014
Myosotis spathulata	N/A	Data deficient	Enright et al. 2014
Tupeia antarctica	White mistletoe; pirita	Regionally critical	Enright et al. 2014

Table 5: Regionally threatened plant species recorded in the Rewanui KNE site

References

³Greater Wellington Regional Council. 2016. Greater Wellington Regional Council Biodiversity Strategy. <u>http://www.gw.govt.nz/assets/council-publications/Biodiversity-Strategy-2016.pdf</u>

⁴Montfort Trimble Foundation, est. 2004. http://www.trimblefoundation.org.nz/

⁵Department of Conservation. 2004. Eastern Wairarapa Ecological District: Survey report for the Protected Natural Areas Programme.

⁶Singers N, Crisp P, Spearpoint O. 2018. Forest ecosystems of the Wellington region.

⁷Beadel SM, Bibby CJ, Perfect AJ, Rebergen AL, Sawyer JWD. 2004. Eastern Wairarapa Ecological District: survey report for the Protected Natural Areas programme. Dept of Conservation, Wellington Conservancy, unabridged. RAP16 Rewanui and Rorokoko Gorge Bush, p73.

⁸Walker S, Cieraad, Grove P, Lloyd K, Myers S, Park T, Porteous T. 2007. Guide for users of the threatened environment classification, Version 1.1, August 2007. Landcare Research New Zealand. 34 p. plus appendix.

⁹Walker S, Cieraad E, Grove P, Lloyd K, Myers S, Park T, Porteous T. 2007. Guide for the users of the Land Environments Classification. Landcare Research Manaaki Whenua.

¹⁰Singers NJD, Rogers GM 2014. A classification of New Zealand's terrestrial ecosystems. Science for Conservation No. 325. Department of Conservation, Wellington. 87 p.

¹¹Singers N, Crisp P, Spearpoint O. 2018. Forest ecosystems of the Wellington region.

¹²New Zealand Threat Classification System (NZTCS) <u>http://www.doc.govt.nz/about-us/science-publications/conservation-publications/nz-threat-classification-system/</u>

¹³Enright P, John O, Silbery T. 2014. List of vascular plants on Rewanui Farm Park and adjacent areas.

¹⁴Department of Conservation. 1987. Ecological Regions and Districts of New Zealand.

¹⁵Enright P, John O, Silbery T. 2014. List of vascular plants on Rewanui Farm Park and adjacent areas.

¹⁶Enright P, John O, Silbery T. 2014. List of vascular plants on Rewanui Farm Park and adjacent areas.

¹⁷Fea N. 2011. Summary report: Rewanui Biodiversity Project 2008-2011.
 ¹⁸Fea N. 2011. Summary report: Rewanui Biodiversity Project 2008-2011.

¹⁹Fea N. 2011. Summary report: Rewanui Biodiversity Project 2008-2011.

²⁰R. Dunlop, MTF, pers. comm. 2016.

²¹Pekelharing CJ, Parkes JP, Barker RJ. 1998. Possum (*Trichosurus vulpecula*) densities and impacts on fuchsia (*Fuchsia excorticata*) in South Westland, New Zealand. New Zealand Journal of Ecology 22(2): 197-203.

²²Nugent G, Sweetapple P, Coleman J, Suisted P. 2000. Possum feeding patterns. dietary tactics of a reluctant folivore. In: Montague TL ed. The brushtail possum: Biology, impact and management of an introduced marsupial. Lincoln, Manaaki Whenua Press. Pp. 10-19.

²³Sweetapple PJ, Fraser KW, Knightbridge PI. 2004. Diet and impacts of brushtail possum populations across the invasion front in South Westland, New Zealand. New Zealand Journal of Ecology 28(1): 19-33.

²⁴Daniel MJ. 1973. Seasonal diet of the ship rat (*Rattus r. rattus*) in lowland forest in New Zealand. Proceedings of the New Zealand Ecological Society 20. 21-30.

²⁵Innes JG. 2005. Ship rat. In: King CM ed. The handbook of New Zealand mammals. Oxford University Press. Pp.187-203.

²⁶Murphy E, Maddigan F, Edwards B, Clapperton K. 2008. Diet of stoats at Okarito Kiwi Sanctuary, South Westland, New Zealand. New Zealand Journal of Ecology 32(1): 41-45.

²⁷King CM, Murphy EC. 2005. Stoat. in: King CM ed. The handbook of New Zealand mammals. Oxford University Press. Pp.261-287.

²⁸Ragg JR. 1998. Intraspecific and seasonal differences in the diet of feral ferrets (*Mustela furo*) in a pastoral habitat, east Otago, New Zealand. New Zealand Journal of Ecology 22(2): 113 – 119.

²⁹Clapperton BK, Byron A. 2005. Feral ferret. In: King CM ed. The handbook of New Zealand mammals. Oxford University Press. Pp.294-307.

¹New Zealand legislation. 1991. Resource Management Act 1991.

²Greater Wellington Regional Council. Greater Wellington Regional Council Long Term Plan: 2018 – 2028.

³⁰King CM. 2005. Weasel. In: King CM ed. The handbook of New Zealand mammals. Oxford University Press. Pp.287-294.

³¹King CM, Flux M, Innes JG, Fitzgerald BM. 1996. Population biology of small mammals in Pureora Forest Park: 1. Carnivores (*Mustela erminea, M.furo, M.nivalis and Felis catus*). New Zealand Journal of Ecology 20(2): 241 – 251.

³²King CM, Flux M, Innes JG, Fitzgerald BM. 1996. Population biology of small mammals in Pureora Forest Park: 1. Carnivores (*Mustela erminea, M.furo, M.nivalis and Felis catus*). New Zealand Journal of Ecology 20(2): 241 – 251.

³³Reardon JT, Whitmore N, Holmes KM, Judd LM, Hutcheon AD, Norbury G, Mackenzie DI. 2012. Predator control allows critically endangered lizards to recover on mainland New Zealand. New Zealand Journal of Ecology 36(2): 141 – 150.

³⁴King CM, Flux M, Innes JG, Fitzgerald BM. 1996. Population biology of small mammals in Pureora Forest Park: 1. Carnivores (*Mustela erminea, M.furo, M.nivalis and Felis catus*). New Zealand Journal of Ecology 20(2): 241 – 251.

³⁵Gillies C, Fitzgerald BM. 2005. Feral cat. In: King CM ed. The handbook of New Zealand mammals. Oxford University Press. Pp.308-326.

³⁶Jones C, Sanders MD. 2005. European hedgehog. In: King CM ed. The handbook of New Zealand mammals. 2nd edition. Melbourne, Oxford University Press. Pp. 81–94

³⁷Spitzen-van der Sluijs AM, Spitzen J, Houston D, Stumpel AHP. 2009. Skink predation by hedgehogs at Macraes Flat, Otago, New Zealand. New Zealand Journal of Ecology 33(2): 205-207.

³⁸Jones C, Moss K, Sanders M. 2005. Diet of hedgehogs (*Erinaceus europaeus*) in the upper Waitaki Basin, New Zealand. Implications for conservation. New Zealand Journal of Ecology 29(1): 29-35.

³⁹Jones C, Sanders MD. 2005. European hedgehog. In: King CM ed. The handbook of New Zealand mammals. 2nd edition. Melbourne, Oxford University Press. Pp. 81–94.

⁴⁰Ruscoe WA, Murphy EC. 2005. House mouse. In: King CM ed. The handbook of New Zealand mammals. Oxford University Press. Pp. 204-221.

⁴¹Newman DG. 1994. Effect of a mouse *Mus musculus* eradication programme and habitat change on lizard populations on Mana Island, New Zealand, with special reference to McGregor's skink, *Cyclodina macgregori*. New Zealand Journal of Ecology 21: 443-456.

⁴²Norbury G, Flux JEC. 2005. Brown hare. in: King CM ed. The handbook of New Zealand mammals. Oxford University Press. Pp.151-158.

⁴³Stewart GH, Wardle JA and Burrows LE. 1987. Forest understory changes after reduction in deer numbers, Northern Fiordland, New Zealand. New Zealand Journal of Ecology 10:35-42.

⁴⁴Nugent G, Fraser W. 2005. Red deer. In: King CM ed. The handbook of New Zealand mammals. Oxford University Press. Pp.401-419.

⁴⁵Nugent G, Asher G. 2005. Fallow deer. In: King CM ed. The handbook of New Zealand mammals. Oxford University Press. Pp.447-459.

⁴⁶McIlroy JC. 2005. Feral pigs. In: King CM ed. The handbook of New Zealand mammals. Oxford University Press. Pp.334-345.

⁴⁷Smale MC, Dodd MB, Burns BR, Power IL. 2008. Long-term impacts of grazing on indigenous forest remnants on North Island hill county, New Zealand. New Zealand Journal of Ecology 32(1): 57 -66.

⁴⁸Young A, Mitchell N. 1994. Microclimate and vegetation edge effects in a fragmented podocarpbroadleaf forest in New Zealand. Biological Conservation 67: 63-72

⁴⁹Norton DA. 2002. Edge effects in a lowland temperate New Zealand rainforest. DOC Science Internal Series 27. Department of Conservation, Wellington.

⁵⁰Norton DA. 2002. Edge effects in a lowland temperate New Zealand rainforest. DOC Science Internal Series 27. Department of Conservation, Wellington.

⁵¹Weedworks. 2006. Rewanui weed survey.

⁵²O'Donnell CFJ, Hoare JM. 2012. Quantifying the benefit of long-term integrated pest control for bird populations in a New Zealand temperate rainforest. New Zealand Journal of Ecology 36(2): 131-140.

⁵³Department of Conservation. 2008. New Zealand Threat Classification System manual.

⁵⁴de Lange PJ, Rolfe JR, Champion PD, Courtney SP, Heenan PB, Barkla JW, Cameron EK, Norton DA, Hitchmough RA 2013. Conservation status of New Zealand indigenous vascular plants, 2012. New Zealand Threat Classification Series 3. 70 p.

⁵⁵Enright P, John O, Silbery T. 2014. List of vascular plants on Rewanui Farm Park and adjacent areas. ⁵⁶Robertson HA, Baird K, Dowding JE, Elliot GP, Hitchmough RA, Miskelly CM, McArthur N, O'Donnell CFJ, Sagar PM, Scofield RP and Taylor GA 2016. Conservation status of New Zealand birds, 2016. New Zealand Threat Classification Series 19. 27 p.

⁵⁷Fea N. 2011. Summary report: Rewanui Biodiversity Project 2008-2011.

⁵⁸Hitchmough RA, Anderson P, Barr B, Monks J, Lettink M, Reardon J, Tocher M, Whitaker T. 2013. Conservation status of New Zealand reptiles, 2012. New Zealand Threat Classification Series 2. 16 p.

⁵⁹Sawyer JWD. 2004. Plant conservation strategy, Wellington Conservancy (excluding Chatham Islands), 2004–2010. Department of Conservation, Wellington. 91 p.

⁶⁰Enright P, John O, Silbery T. 2014. List of vascular plants on Rewanui Farm Park and adjacent areas.

Greater Wellington Regional Council:

Wellington office PO Box 11646 Manners Street Wellington 6142

T 04 384 5708 F 04 385 6960 Upper Hutt office PO Box 40847 Upper Hutt 5018

T 04 526 4133 F 04 526 4171 Masterton office PO Box 41 Masterton 5840

T 06 378 2484 F 06 378 2146 Follow the Wellington Regional Council

info@gw.govt.nz www.gw.govt.nz October 2019 GW/BD-G-19/94

