Submission from Terry Porritt 114 Akatarawa Road **Upper Hutt**

Kaitoke Regional Park Management Plan Review

General Comments:

The draft management blan would appear to safeg ard the wellbeing of Kaitoke Regional Park into the foreseeable future.

It is an excellent document, with which from my rather limited perspective of tramping and keenness on conservation of the bush, I see little to comment upon.

Specific comments regarding proposed new tracks:

The proposed low level track connecting from Benge Flats to Pakuratahi is a great idea. The connecting tracks to the Ridge Track to form extended loop walks are also good.

However the suggested track up Norberts Creek (Zone 2) to link with the existing clay road (The Golden Road) leading to the catchment area, from my point of vi ew is not a good idea.

These are my reasons:


Tramping clubs and Forest and Bird already use this area quite frequently for **short** day tramps, and for access to the catchment area.

Routes within this area include (as known locally), Warren's Saddle, Bent Punga Track, Circle Track, Brown Track, and a spur down to near Hutt Forks.

These names orginated from the late Dave Peebles in whose memory a seat was built on the Ridge Track.

These named 'tracks' are not tracks within the definition of being benched and graded, but just routes through the bush. Only the 'Brown Track' leading to The Golden Road' has unremovable brown paint, originally put there by someone 25 or more years ago.

I would consider that any further development by way of a cut, benched and marked track would detract considerably from the attractiveness of this nicely regenerating area, and as mentioned existing groups use the area happily



1 5 NOV 2004

without the benefit of such a track.

I also suggest that it would create unecessary access for the general public, as they are already well catered for by existing walks and tracks, and with those proposed.

In case this should sound 'elitist', my consideration is based upon aiming to preserve as much of the 'front country' as 'remote experience' as possible, with no tracks, no huts, **so** that a remote experience can be enjoyed by people for whom **the** true **back** countrywilderness is beyond their capabilities

This concept was first put forward as far as I know by Kelvin Lloyd in an article in the **FMC** Bulletin, Number **138**, November **1999**, 'Thoughts on Wilderness''.

Perhaps this should be on the reading **list** of all concerned with management of such lands :-)

I will quote from his article;

"Yet this wilderness is under pressure - particularly in the "front" country...."

..."Hence it is crucial to retain a reasonable amount of "remote" land in the "front" country, in addition to designating more wilderness in the "back" country."

Iknow the Norberts Creek area is tiny compared with the more generalised ideas of Kelvin Lloyd, but the same principles of preserving a feeling of remoteness should in my opinion **still** apply.

4 emg Pmtt

Wellington Regional Council

3 NOV

2 2004

Doc. No. 18 0001 M. Maith M. Charth

24 Harbourieu Road Lower Hutt 21-11-04

Dear Trecia,

Attached is my (brief) submission.

I intend to document and describe the whitewater valuer of the Hut Gorge but this will take some time and therefore I am sending this to ensure I make the deadline.

Yours sincerely,

alan Dell

PS I am happy to discuss any guestions of you may have about how we we the Gorge.



Kaitoke Regional Park **Draft Management Plan**

Submission Form

www. hulkayakers. org. nz

Name: Alam Bell

Organisation (If relevant): 44# Valley Canoe

Address: 24 Harbourview Road Contact number: 027 444 77) 9 Lower Hutt

(OU) 5666334

The Kaitoke Regional Park Draft Management Plan sets out the vision, objectives and policies for managing the park. It provides a framework for addressing *issues* across the park in a comprehensive and consistent way. We would like your comments on the draft plan by 31 December 2004. You may wish to consider the following points.

What do you think are the park's most important values? Does the plan cover those values? The whitewater resource in the Kaitoke

(Hutt). garge. The plan does not comprehensively cover this resource or its future management The plan only gives brief mention of this valuable resource.

Do the plan's objectives and policies address the different management issues

with respect to managing the whitewater resource, the plan fails to address any issues regarding access to and availability of the valuable and unique whitewater resource in the Hutt Gorge.
The lack of acknowledgement of the whitecoater
resource is of concern to the Hutt Valley Conce who use the garge frequently for active

Please send your submission to: Kaitoke Regional Park Management Plan Submissions Greater Wellington - The Regional Council, PO Box 11-646 Wellington, Or email them to parks@gw.govt.nz Submissions close on 31 December 2004

3.	In the park, which	activities do you spend	d the most time doing
----	--------------------	-------------------------	-----------------------

- walking / (person al) (a)
- (b) tramping
- (c) camping
- swimming (d)
- dog walking / (personal) (e)
- horse riding **(f)**
- (g) mountain biking
- other (please add) Kayaking (personal a tivec) (h)

For those activities, are the plan's policies and maps clear?

Policies and maps are clear for walking but totally lacking for kayaking.

4. Has anything been missed?

There is no policy regarding the long ferm use and natural values of the Hutt Conge and environs. For example, what is the policy regarding the use of the Googe for hydroelectricity? Such a use would be incompatible with Kayaking and would completely, after the (natural) nature of the Gorge as it is today.

5. Do you have any other comments or suggestions?

The plan should be expanded to include policy on the whitewater resource and the environs of He Hutt Gorge. In particular, the valuable and unique whitewater should be acknowledged and a policy formulated which aims to protect the natural river flow (subject to existing use for water supply) for fitue generations of New

Please send your submission to: Kaitoke Regional Park Management Plan Submissions Greater Wellington - The Regional Council, PO Box 11-646 Wellington, Or email them to parks@gw.govt.nz Submissions close on 31 December 2004

Trecia Smith

From: Alan Bell [bellac@xtra.co.nz]
Sent: Sunday, 21 November 2004 21:04

To: Trecia Smith

Subject: Some comments on the Hutt Gorge whitewater resource

For your information here are some comments regarding kayaking in the Hutt Gorge.

Thanks to those who responded. Alan

Joe Wilson - Otaki Hutt Gorge?

The best damn river for miles around. You can quote me on that. Excellent character with bedrock and large boulder streambed. Close proximity to large population of paddlers (and of course that population exists mainly due to having such a good river nearby). Scenic wilderness run through old growth native forest. Good water quality due to the relatively undisturbed catchment. Play spots! - too numerous to count at the optimum flow.

Jason Juno - Wellington

The Hutt Gorge is an easily accessible section of Grade 3+ whitewater, that

can be very technical when you challenge yourself or at a higher flow. The

gorge offers something for everyone with technical drops and great playspots.

Gareth Evans - Whakatane Kayak Club Sometimes it's fun, sometimes it's scary fun, it feels as if you are in the middle **of** the wilderness while still being in easy reach of civilization. It really is the best piece of higher grade whitewater near Wellington.

Jeremy Robbie - Wellington It is the only decent run within 40min of Wellington!

Matt Sime - Eastbourne

I like the Hutt George because, as a newcomer to the world of white water,

it stands as something \in or me to aspire to. I am awaiting with great anticipation the day that I have the ability to tackle this portion of the

Hutt River.

Tomasz Swinarski - Naenae Hutt Gorge is Gorgeous! :)

Alan Bell Registered Forestry Consultant MNZIF P O Box 30-201, Lower Hutt, New Zealand 22 Harbourview Road, Lower Hutt, NZ Tel/Fax 04 570-0232 Mobile 027 444 777 9 A/H Tel 04 5666-334 Email: bellac@xtra.co.nz

Doc. No. 📈

Referred to

Kaumatua Tramping Club - Wellington

Incorporated

A club formed to enable P O Box 30-967
members to enjoy tramping Lower Hutt
at a pace governed by
their age and wisdom

Comments on Kaitoke Regional Park Management Plan review

This Club makes extensive use of the Kaitoke Regional Park facilities in arranging tramps for members through all areas of the park throughout the year.

The Club is very happy with **the** present management of the park, the standard and maintenance of facilities within the park, and the services provide by Greater Wellington staff.

The proposed new tracks listed on **page 39 of** the **Daft** Management Plan are supported by **this** Club. They will provide an increase in the range of tramps and **walks** within the **park** for walkers and trampers of differing levels of **skill and** experience. The proposed track in the Norbert's **Stream** area will also add the variety **of** tramping available.

The track marked on the Park Map 1 from the Putaputa Forks to **the** Ridge Track is not formally marked and is more like a "route" than a track. This could be marked more clearly for people moving from Putaputa Forks to the Ridge Track to improve its use **as** an **escape** route for kayakers **and** d e r s on the **Hutt** River. We feel that **this** track should NOT be marked in the opposite direction **as** it would attract inexperienced and ill-equipped walkers to take risks beyond their capabilities.

A similar "route" from the Kororipo Forks to Ridge Track would also assist people using the Hutt River in the event of an incident.

The present emphasis on planting, pest management and control, and on developing interpretation should be continued.

The Kaumatua Tramping Club – Wellington Inc will continue to monitor the **development of** the Management Plan for the Kaitoke **Regional** Park.

David Weston

hur Weston

President

24 November 2004

3

N.Z. Motor Caravan Assn. Inc.

The Association of Self-propelled Caravans



FILE REF

Wellington Regional Counci

10 December 2004 15 DEC 2004 Do

Kaitoke Regional Park Management Plan Greater Wellington – The Regional Council PO Box 11-646 Wellington Doc. No. 23576-76Referred to Date/in:
Mwaishi
TSmith

SUBMISSION FOR KAITOKE REGIONAL PARK DRAFT MANAGEMENT PLAN REVIEW

RGAN SAT N	NZ Motor Caravan Association Inc.
O I IO CONTACT NAME	Nguyen Trinh Ly Resource Management Co-ordinator
ADDRESS FOR SERVICE	NZ Motor Caravan Association Inc. PO Box 72147 PAPAKURA AUCKLAND

Introduction

Motor caravan tourism is one of the fastest growing recreation activities within NZ. The NZ Motor Caravan Association Inc currently represents 14,165 family groups nationwide who own motor caravans (total & 26,416 adults). NZMCA membership has doubled since 1998. It is estimated we represent 75% of NZ private motor caravan owners. There are also currently around 2,500 rental motorhomes available, which are fully booked and therefore on the roads evey day during peak periods.

The purpose of the New Zealand Motor Caravan Association is to foster and advance the Motor Caravan movement by providing relevant services and information, promoting fellowship, vehicle safety, road courtesy and protection of the environment.

The association actively promotes self-containment for motor caravans and all members, whether self contained or not, must comply with the NZMCA Code of Conduct.

1. Specific provisions this submission relates to:

General recreation policies

Page 26 Section 3.12: To permit camping and Overnight stays, including campervans, at designated sites only. These sites will be indicated at entrance areas and in brochures.

Stays are for a maximum of one week. Campervan dumpsites are not provided. - Support

2. NZMCA supports the provision

NZMCA commends Council's draft which permits the activity of motor caravan recreation in the Kaitoke Regional Park (at designated sites only).

As stated under general recreation policies page 26 section 3.12, overnight stays are permitted for a maximum of one week at designated sites only. The association request Council to include motor caravan recreation in Table 2, page 25 Kaitoke Regional Park activities and uses by zone.

The association supports the Regional Council decisions regarding motor caravan recreation at this point in time, even though Council has made no distinction between camping, motor caravan recreation or self contained motor caravans. Certificated self contained motor caravan recreation is a low impact activity, as mention in previous submission.

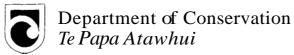
3. Decision Sought

NZMCA request Council to amend Table 2: Kaitoke Regional Park activities and uses by zone by inserting new words motor caravan recreation into the table under the zones (areas) that permits motor caravan recreation in table 2, page 25 to clarify Council decision.

NZMCA hope Greater Wellington Regional Council will consider the comments and suggestions made and I look forward to being further involved in the Kaitoke Regional Park Draft Management Plan.

Nguyen Trinh Ly

Resource Management Co-ordinator



SAS-01-01

16 December 2004

Wellington Regional Council
2 1 DEC 2004

FILE RES	OU/IL
Doc. No.	
Referred to	Date/Int_
M. Waitt	
T. Smith	
7	

Trecia Smith Advisor Parks and Forests Greater Wellington PO Box 11646 Wellington

Dear Trecia

Thank you for opportunity to comment on the draft Management Plan for the Kaitoke Regional Park. The Kaitoke Regional Park and adjoining water catchment area are part of the wider Tararua/Rimutaka ecological area that is very important to the region both ecologically and in terms of the recreational opportunities it provides.

While I support the general management direction and the policies in the draft plan, it would be useful to also have some clear indication of what management actions (for example monitoring, protection work or restoration) Thappen over the next few years.

Ecosystem Protection and Enhancement

Some threatened plants have been recorded in the Kaitoke Regional Park. An additional policy could be added to protect the threatened native plants within the reserve, and to consider using them for restoration plantings. A vascular plant list for the park could be added as an appendix including the species that currently occur there and the species that may be introduced as part of restoration work.

The Nationally threatened Peraxillatetrapetala (with a status of Chronically Threatened - Gradual Decline) occurs beside track between Kaitoke and Te Mama (S26 939135). This, should be listed as a significant feature (on page 15).

Some other threatened native plant species that have been recorded at Kaitoke include Grammitis pseudodliata - strap fern (Regionally Data Deficient); Cyathea cunninghamii-gully tree fern (Regionally Sparse); Thelymitra aff. ixioides (Nationally Sparse, Regionally Critical). Further records of these species be important.

Historically Dactylanthus taylorii, Galium trilobum and Libertia perepans once occurred in the park. Survey for these species should be on-going or these species could be used in restoration plantings.

The area also supports Northern rata (Metrosideros robusta) which is not nationally or regionally threatened but is an important flagship species for the lower North Island. This should be a key part of restoration work.

Some special plant species have been recorded in the vicinity of the park but not actually inside the boundanes. These should be surveyed for or, in the case of Brachyglottis, introduced to suitable habitats:

- a) Brachyglottis lurkii var LTk Kirk's tree daisy (Nationally Serious Decline, Regionally Critical) found in the Akatarawas and on the Puffer.
- b) Plumatochilus tasmanicum (Nationally Critical) found on the Puffer Track. Only site in the lower North island.

Some specific monitoring (in Table 3 page 36) should be specified for the threatened plant species.

Sticherus cunnunghamiii is spelt wrong on page 15.

Page 15 refers to "Department of Conservation categories B and C" used for birds. These ranks have been replaced by a new threat classification system which list the NZ pigeon as being in gradual decline, the bush falcon as being nationally vulnerable and the red crowned **kakariki** as not threatened.

Sustaining.Opportunities and Use

I support the general approach to the recreational opportunities in the draft plan. Regional parks are an important **link** in the open space network that makes up the suite of outdoor recreation opportunity available in the Wellington Region. Wellington Conservancy affirms the role of the Regional Council in managing regional parks as urban fringe, semi remote visitor opportunities.

I note that a new national standards hand book (SNZ HB 8630: 2004) for constructing new tracks and upgrading existing tracks is available. These standards have been adopted by DOC and will be the benchmark for track management.

Please contact Sarah Bagnall at this office if you have further queries with the plan.

Yours sincerely

Jeff Flavell

Community Relations Manager

For Conservator

Page 12 of 19



Please Quote TNZ Ref: PL/9/WRC/0 (ID 040030)

21 December 2004

Greater Wellington PO **Box** 11 **646 WELLINGTON**

ATTENTION: TRECIA SMITH

Dear Trecia

PK /13 /	01/11
	40837
Referred to	Date/Int
Mhaip	REV.
TSnita	
4	

KAITOKE REGIONAL PARK DRAFT MANAGEMENT PLAN

Thank you for forwarding a copy of the Kaitoke Regional Park Draft Management Plan for Transit New Zealand's (Transit's) information and comment.

Transit has the statutory responsibility to operate the state highway system in a way that contributes to an integrated, safe, responsive and sustainable land transport system pursuant to s.77(1) of the Land Transport Management Act 2003 (LTMA). Therefore Transit is now required to consider management for the demand for state highways and play a greater role in resource management processes relating to land uses, which have the potential to adversely affect the state highway system.

State Highway 2 is adjacent to the southern park boundary and the park is accessed via side roads from State Highway 2. Therefore there is potential for use of the Regional Park and existing access points to impact on State Highway 2 in this location.

Policies in relation to access or other traffic generating activities within the park should recognise their inherent impact on the demand and sustainability of the state highway network. In light of the above Transit supports Policies 1.7 and 1.14:

- 1.7 When considering applications for new or renewed activities or uses affecting the park to:
 - provide for activities and uses that are sustainable and contribute to a sustainable region.
 - Discourage or prohibit activities and uses that are unsustainable, detractfrom a sustainable region or are incompatible with park values.
- 1.14.1 To advocate for and encourage greater access to the park from public transport and for non-vehicular access (e.g. walkers, mountain bikers, horse riders).

Transit should be considered an affected party in relation to changes to park access or any activities that could increase traffic generation. We would therefore expect to be consulted in relation to any development or activity within the park that had the potential to increase demand on the state highway network.

Wellington Regional Office

Signage in relation to activities on land adjoining the state highway can be distracting or hazardous if not appropriately located and designed. If any changes to park signage are proposed which would be visible from the state highway, then once again Transit should be considered to be **an** affected party.

Transit would like to express our continued interest in the formation of this document.

Please feel free to contact me if you have any questions regarding the above or if you wish to discuss any of these matters further.

Yours sincerely

Penny Thomson

Resource Planner DDI: **(04)** 801 2591 F M: **(04)** 801 2599

PRR

E-mail: penny.thomson@transit.novt.nz

Page 14 of 19



22 December 2004

Trecia Smith Advisor, Planning and Policy Parks and Forests Division Greater Wellington Regional Council Box 11-646 WELLINGTON.

Dear Trecia,

SUBMISSION ON KAITOKE REGIONAL PARK DRAFT MANAGEMENT PLAN.

Attached are our recommendations for the continued care of Te Marua Bush, drafted by those of our members who have had a long association with the Bush, in particular, ${\bf Dr}$ Ian Atkinson, Barbara Mitcalfe and me.

You will be aware how highly we value this forest remnant., and we acknowlege once again how much we have appreciated the opportunity to work in partnership with ${\tt GWRC}$ to care for it. The generous grants made in recent years by GWRC have made it possible for us to control the small quantities of weeds and pesi plants which remain after contracted weed work, and the bait stations serviced by the rangers are succeeding in keeping down the numbers of pest animals.

Please do not hesitate to contact us if you wish to discuss any aspect of our submission.

If hearings are held, we would like to speak in support of this submission.


Yours sincerely,

J. C, Horne, Vice-President, WBS, on behalf of Joyce Stretton, President.

Э₽

Wellington 6036

New Zealand



www.wellingtonbotsoc.wellington.net.nz

16 December 2004

Trecia Smith
Advisor. Planning and Policy, Parks and Forest
Wellington Regional Council
Box 11-646
WELLINGTON.

SUBMISSION: KAITOKE REGIONAL PARK DRAFT MANAGEMENT PLAN RE POLICY 2.6.: RECOMMENDATIONS FOR MANAGING TE MARUA BUSH

- # The existing joint management agreement begun in 1990 between Wellington Botanical Society (WBS) and Greater Wellington Regional Council (GWRC) continue.
- # The Bush continue to be managed as an indigenous forest remnant, not as a landscaped entity.
- # An ecological study be done to determine whether any plant taxa not currently present in the Bush, are appropriate for introduction to it, meanwhile any planting in/around the Bush, to include only those locally sourced and locally appropriate indigenous plant taxa already found in the Bush.
- # The Bush be monitored yearly by an appropriately qualified botanist or ecologist who shall report on its health to the Manager, Parks and Forests Division, GWRC, according to criteria agreed by GWRC and WBS.
- # Because of its barely sustainable size and its high edge-to-mass ratio, every possible opportunity be taken to extend the Bush by appropriate planting.
- # Any indigenous plant material be removed from the Bush only by a person/persons with a current **GWRC** collecting permit.
- # Any work undertaken in the Rush, be authorised in advance by GWRC and/or WBS, as appropriate.
- # A notice describing the significance of the Bush be erected nearby, specifying that it is an offence to deposit rubbish there.
- # In addition to the twice-yearly WBS work bees, weed and pest plant control be contracted out as of need.
- # GWRC maintain and monitor pest animal control in the Bush.

Yours sincerely.

J. C. Horne, Vice-President, WBS, on behalf of Joyce Stretton, President.

C:\BARBARA\TMBMGTPL.DRA

To:

tax: 802 0300

13 December 2004

Trecia Smith Advisor. Planning and Policy Parks and Forests Division Wellington Regional Council BOX 11-646 WLLINGTON.



SUBMISSION: KAITOKE REGIONAL PARK

FROM WELLINGTON BOTANICAL SOCIETY. IN THE PERSON OF BARBARA MITCALFE. IAN ATKINSON AND CHRIS HORNE

PRINCIPLES RECOMMENDED FOR MANAGING TE MARUA BUSH

- The Bush continue to be managed as an indigenous forest remnant, not as a landscaped entity.
- # The existing joint management agreement begun in 1990 between Wellington Botanical Society (WBS) and Greater Wellington Regional Council (GWRC) continue.
- Any indigenous plant material be removed from the Bush only by ${f a}$ person/persons with ${f a}$ current ${f GWRC}$ collecting permit with quantities and species specified,
- A notice describing the significance of the Bush be erected nearby, specifying that it is an offence to deposit rubbish there.
- Because of its barely sustainable Size and its high edge-tomass ratio, every possible opportunity be taken to extend the Bush by appropriate planting.
- An ecological and geological study be done to determine whether any plant taxa not currently present in the Bush, are appropriate for introduction, meanwhile any planting in/aroundthe Bush, to include only those locally sourced and locally appropriate indigenous plant taxa already found in the Bush.
- Any work undertaken in the Bush, be authorised in advance by GWRC and/or WBS, as appropriate.
- In addition to the twice-yearly work bees organised by WBS, weed and pest plant control be contracted out as of need.
- The **Bush** be monitored yearly by an appropriately qualified botanist or ecologist who shall report on its health to the Manager, Parks and Forests Division. GWRC, according to criteria agreed by GWRC and WBS.
- The water table in the Bush be monitored by an hydrologist especialiy after heavy rain.
- GWRC maintain and monitor pest animal control in the Bush.

Barbara Mitcalfe

 \mathcal{L} , \mathcal{L} , \mathcal{L} Page 17 of 19 28 Kaihvia Street Morthland 29 December 2004 Wellington 6005 Bonbara Mitcalfe PARKS + FORESTS ATTHE TRACE Smith 15 Boundary Rd Greeter Wellington Reprovid Council Wath 5. FILE REF. PK/13/01/11 10 Box 11 646 WEUNGTON Wellington Regional Council Doc. No. 24163 7 Referred to Date/Int 0 5 JAN 2005 meath Dear Trecia SUBMISSION: VAITONE REGIONAL PARK -DRAFT MARGENERET PLANT Thanks you for the apportunity to Presont - Phis Submission. VALLEY AKATARAWA we submit that the Council Should seek to obtain access from the park to Aketorawa Velley by either purchase of lend, or negotestion of an exemper, for trompers. The long ridge which begins just ipstream of the foot bridge at Pakuratelii Fortis, and which sate boundary of the weter collection area, has been used by Tararua Transies towards private land in the Aleatarawa Valley we would like to Speak in support of this submission, and may then wish to vaise other matters such as intensified post animal control, yours Sincerely 63 Liteals 3. C. Home

weilington Hegional Council 0 5 JAN 2005

PK-13/01/11		
Doc No. 241637		
Referred to	Date/inc	
Muath		
TSmits.		
Da	rl	
	Doc No. 24	

greater WELLINGTON THE REGIONAL COUNCIL

Page 18 of 19

Kaitoke Regional Park Draft Management Plan

28.12.04

Submission Form

Name: K.W. BILL) MILNE

Address:

32 MULBERRY ST. MAUNG ARAKI

COWER HUTT

FOREST J. BIRD Organisation (If relevant): RIMVINKA FRIENDS PARKTRUST KAUMATUN T. CLUB.
FRIENDS OF BELMONT R.P.

Contact number: 04/5894644

The Kaitoke Regional Park Draft Management Plan sets out the vision, objectives and policies for managing the park. It provides a framework for addressing issues across the park in a comprehensive and consistent way. We would like your comments on the draft

What do you think are the park's most important values? Does the plan cover those

plan by 31 December 2004. You may wish to consider the following points.

values? And Vision Policy. Good Stameworks,
Sood Pest Management Stategy
New Good Park Management. New Edwards for great and a
always help tul.

2. Do the plan's objectives and policies address the different management issues clearly?

3.	In the	park, which activities do you spend the most time doing:		
	(a)	walking		
	(b)	tramping V		
	(c)	camping		
	(d)	swimming		
	(e)	dog walking		
	(f)	horse riding		
	(g)	mountain biking		
	(h) :	other - (please add) ing Jeornylu, to Various Parts of Kailoke Regiona 1 18		
	Line	ing Terrope, to Various Pass of		
	For those activities, are the plan's policies and maps clear?			
		2-6 + 2-9 + 2-14 + 2-20 1 in the main		
	✓	ose activities, are the plan's policies and maps clear? 2.6 + 2-9 + 2.14 + 2.20 in the main 3.1 + 3.7 3-9 not happy with 3.30.		
/	Gener	ally support for whole Plan.		

4. Has anything been missed?

insist on Keeping ecological corridor to all local native Bush areas. Le Rimutaka, Jasarua 1 Hutt Catchments. for all Tauna + Flora

Do you have any other comments or suggestions?

Continue Pakuratahi River Walk to make look loack white Tellarua Ridge Track. Perhaps a new track up the Irue right of what I all the Island (formed load) No the Heth Forks is up past the Tolara Sturch.