Attachment 2 to Report 04.425

Copies of the Submissions on Kaitoke Regional Park Management Plan Review

60 Leinster Avenue, Wellington Regional Council Raumati South, Kapiti Coast. FILE REF: 1/5/04 PK/13/01/11 0 5 MAY 2004 Kaitake Regional Park Submissions, menter Wellington, Doc. No. 206181 Referred to Date/Int PO BOX 11646, Minaititi Trecia Wellington ; Det Ser Maden, Jou are seeking submissions on the maposed neview of the management plan -The park is a jewel! I and may Territy members and friends visit it often for picnics, walks etc. When I have visitors from around New Zealons and oversees it is one of the first places I "show off" to them. They are usually emaged that such a beautiful place should exist so close to "civilization" readily accessible b. a main high mare by a main highway in most cases mater access into buch areas is via old logging tracks where realess to say large frees have been removed -how fortunete that the access into this buch area was for a water supply - not for milling. The perh has been sensitively set up to cater for a range of activities -walking, framping, fichicking, fishing etc and is main this and well maintained. Orgradulations and thankyon for visit what you have done - I will be happy to for no change - let the present management of Outinue. Continue. If this sounds like an advertisement for the pit

Kaitoke Regional Park Management Plan Review


Submission Form

١

) 2.

Name Glen Falconer

Organisation (If relevant)



greater WELLINGTON

THE REGIONAL COUNCIL

- The Kaitoke Regional Park Management Plan sets out a vision, objectives and policies for management. It provides a framework for addressing issues across all the park in a comprehensive and consistent way. Currently we are reviewing the plan and we would like your feedback.
- 1. What do you like about the Park and its management?

I am happy with the way everything looks to date. Its good to see areas being fenced off to stock Being able to book out primic areas

The Hutt water (atchment become parit of the Parke & for comping to be allowed at relected locations, in the latchment. More Intensive best Animal Management at selected site equarand

What would you like to see improved within the Park or its management?

Please send your submission *to:* Kaitoke Regional Park Management Plan Submissions Greater Wellington – The Regional Council, PO Box 11-646 Wellington, Or email them to parks@gw.govt.nz Submissions dose on June 30 2004

- 4. In the Park, which activity do you spend the most time doing:
 - (a) walking
 - (b) tramping
 - (c) camping
 - (d) swimming
 - (e) dog walking
 - (f) horse riding
 - (g) mountain biking
 - (h) other (please add)
- 5. What do you think are the Park's most important values?

Biodiversity People Management facilities Recreation

6. Do you have anycomments on the current plan?

Please send your submission to: Kaitoke Regional Park Management Plan Submissions Greater Wellington – The Regional Council, PO Box 11-646 Wellington, Or email them to parks@gw.govt.nz Submissions close on June 30 2004 Wellington Regional Council

1 5 JUN 2004



FILE REF

Kaitoke Regional Park Management Plan Review

Submission Form

Name

Organisation (Ifrelevant)

1			
DOC. NO. 212741.			
Date/Int			
UN			
ar .			

TERRY PORRITT 114 WOFARAWA & WAPER HUTT

The Kaitoke Regional Park Management Plan sets out a vision, objectives and policies for management. It provides a framework for addressing issues across all the park in a comprehensive and consistent way. Currently we are reviewing the plan and we would like your feedback.

What do you like about the Park and its management?

There has been a vast improvement in the quality of Kaitoke Regional Park since management of the area was assumed by the Regional council from the old Wellington Regional Water board. I particularly appreciate the active encouragement of public use and access by the council, as distinct from the hostile attitude of the water board days. The re-growth of bush in areas only seen by trampers has been excellent due to control of deer, pig and poseum numbers.

What would you like to see improved within the Park or its management? 2.

The Ridge Track at the Twin Lakes (Hacaskill Lake) is treacherous underfoot even with good boots - needs Ne-surfacing. The gorse in the paddocks there is quite out of hand and is preventing access to the river terrace.

I would like to see public access become available to the western side of Kaitoke Regional Park in the area of cloustonville. For over 40 years individuals & clubs have had access over privato Rand. This accept was closed off about 3 years ago. How would you like to see the Park in 20 years?

3.

Much the same as it is now (grin). I would not like to see excessive development, commercial activities, or other schemes that would detract from its unique status.

Please send your submission to: Kaitoke Regional Park Management Plan Submissions Greater Wellington - The Regional Council, PO Box 11-646 Wellington, Or email them to parks@gw.govt.nz Submissions close on June 30 2004

- 4. In the Park, which activity do you spend the most time doing:
 - walking (a)
 - ((b)) tramping
 - (C) ···· camping
 - (d) swimming
 - dog walking
 - (f) horse riding
 - (g) mountain biking
 - (h) other - (please add)
- What do you think are the Park's most important values?
 - The most important values of viaitoke Regional Park are the bush & river experiences it gives to visitors. It is THE place to take overseas visitors to the area, so that they can get a glimpse of New Zealand Bush so near to the capitol. It is suitable for people of all ages and levels A fitness or disability to enjoy and appreciate,

6. Do you have any comments on the current plan? Since the 1991 Management Plan, the catchment area has been opened to the public, albeit with more sign boards, bridge and track facilities, in the Hutt Forks area, than was originally proposed at meetings with interested groups prio to opening. Signboards around the area say "plan your trip to get through in one day". This in my opinion is a sop to the management decision not to allow camping, as it is manifest impossible to do that on many routes, and "we all know" that camping does take place. The "seven hours to Renata Hut" sign near the Eastern Hutt River is also manifest nonsense UNERS YOU are Steve GUMEY. MANAGEMENT NEED TO

EAS THEY ALSO NEED TO GET REAL WITH THE GET REAL. REPEATED STATEMENTS ABOUT TANES TRACK ATTUNNEL GULLY RESORV BEING SUITABLE FOR WHEEL CHAIRS - IMPISSIBLE J

Please send your submission to: Kaitoke Regional Park Management Plan Submissions Greater Wellington - The Regional Council, PO Box 11-646 Wellington, Or email them to parks@gw.govt.nz Submissions close on June 30 2004

This relates to clause 3.2.10 KRP Management Plan, Part 1.

UNAUTHORIZED ROUTE/TRACK MARKING & CLEARING IN KRP

I have raised this matter with WRC in the past several times, but as far as I know, no messages have gone out to local tramping and walking clubs about this practice.

The level of bush **skills** has declined over the years, **as** has been mentioned both **in the** FMC Bulletin and by **SAR** advisers.

So over the last ten **years** or **so**, we have seen extensive marking of **routes within KRP**, taking **the** form **of dazzle** paint, ribbons, venetian blinds, "DOC" orange trianglestogether with unwarranted cutting back of **the** bush on **those** routes. I have noted with sadness much cutting **of** young seedling trees that have been **'in** the way' of uncaring trampers.

Only my continual removal of the markings **has** helped to keep the local bush **in** a clean condition whereby one **is** not assailed **by** visual pollution. There *is* nothing that can be **done** about destroyed bush.

Just two examples:

A route from the Catchment boundary to the vicinity of Hutt Forks, so densely festooned with ribbons, that a blind person could have found his way by feeling the ribbons which were only an arms length apart.

have **cleared** this route too many times to remember.

A so-called Chief Guide/Club Captain of a tramping club, so inexperienced in bush navigation that he **complained about marker** removal because **otherwise he** couldnt find his way!

Thus the wrong messages are being given to new dub members, and the problem proliferates.

WHAT I WOULD LIKE TO SEE IS:

1. All local clubs and walking groups in the area to be periodically reminded to observe the 'bush *code'*, take only **photos**, leave **only** footprints, **, and**to be told firmly not to cut, clear and **mark their** own tracks in any way.

2. Incorporate this sort of message onto information boards in the area.

This relates to clause 3.1.2 (4), KRP Management Plan Part 1, and (now obsolete) clause 2.1 Part 2.

CAMPING WITHIN KAITOKE REGIONAL PARK WATER CATCHMENT AREA

You actually do have to have tramped extensively through the catchment area to appreciate how big the area really is.

I get the impression that Council management did not have this hands on experience, and I'm guessing that maybe, when it was decided to open the **area** up to the public, that regard **was** not paid to field staff views on the impracticability of being able to traverse the area in one day.

First proposalsat early meetings with interested parties suggested that no more than *30* people from approved clubs with permits, **be** allowed at any one **time**. It was proposed that the area remain a wilderness with no tracks, huts or signposts put in.

That was relaxed to generallyadmit the public, and extensive signposting was put up near the Eastern Htt and at the wateworks. A marked track to Htt Forks pointing to Quoin was cut, the 'Gut Buster' route to the Eastern Hutt was marked, and a swing bridge built to replace the 3 wire bridge across the Eastern Hutt river.

So the effect has been to positivelywelcome and encourage the general public to the area, rather than maybe just the smaller 'elite' skilled tramping groups as originally envisaged.

There are signs at strategic places around the catchment boundary **asking** that trips through the catchment are arranged **so** as to **get** out in one day. I would suggest that if you have the fitness of a Steve Gurney 'Ironman', then **this** may **just** be, possible.

Now that **access** at Cloustonville has been **closed off** travelling through the catchment in one day is even more difficult.

The time of seven hours to Renata Hutt an one signboard, going via the Western Hutt river is, *in* my humble opinion, to satisfy the management decision of no camping. As t said, a Steve Gurneycould do it in that time, but not an average tramper.

Now "this well known" that camping does take place, in the same way as it is, and was, well known that trampers went through the catchment area for years ever since it was 'closed to the public' in the 50s and until it was opened up in the 90s.

It is probably also a well known fact that a blind eye was turned by head rangers over the years if entry to the catchment was made discretely, especially on We western side where it was said to me by the chief ranger at the time "that is too far away to worry us"

OK SO WHAT I ASK IS:

Please revisit the current no camping rule as a number of years have gone by since *the* Catchment was opened up, and it is due for re-assessment.

I think most sensible trampers would be happy with a ruling or recommendation that camping should not be within say 50 metres or thereabouts of a waterway

['Ordinary' people would maybe have some regard for the current rule if WRC could also demonstrate that the animals have been trained not to defecate near to streams and rivers :-)]

This relates to clause 3.1.1, Park Entry Areas, KRP Management Plan, Part 1

ACCESS TO WESTERN SIDE OF KAITOKE REGIONAL PARK

have mentioned and the submission form, this is an amplfication.

Staff with long departmental memories will recall that the western side of KRP was once part of Tararua Forest Park, and became **a** significant addition to **the** parkafter a land swap with DOC.

For **very** many years, the public and tramping clubs had enjoyed access to this area, ie Frances Stream **and** Maymorn Ridge, by permission of a local landowner, Redington, at Cloustonville. For that we were grateful.

Now he and one **R**. Kirk, a recent adjacent landowner have denied access on the grounds that **it would** interfere with a commercialier venture, as is their perogative as landowners.

As a result, it **now** takes *a* full days travel to reach this part of KRP from either the **'Odlins'** road off Akatarawa road summit, or from the KaitokeWater works. This means that this part of KRP is effectively removed from *reasonable* public access.

It also illustrates again the rather impractical messages on WRC notices around the Catchment area of getting through the Catchment area in one day, but that **is** another issue.

WHAT I WOULD LIKE TO SEE IS:

The Regional Council to attempt to negotiate a public right of way from the Akatarawa Road to the **vicinity** of the headwaters of the **Putaputa** or Kerekere streams, thus opening the area once again to reasonable **access**.

Alternatively and this is just as difficult, to cut a track over Council land from the vicinity of Fern Valley through to the upper reaches of FrancesStream in Tararua Forest Park.

This would still be a long way from KRP, and still a days travel.

A close watch kept on the encroachment of landowners bordering the western **side** of KRP into possible commercial activities within **KRP**, for example commercial deer hunting. [It may be significant that the Maymorn Ridge has been recently cut and 'privatety' route marked from Maymorn _ unction southwards, even though there is now no public access from Cloustonville].

Also in the **past** I have seen cattle grazing in the bush nearly as far as Kakariki, it

is disconcerting to say the least to meet homed beasts unexpectedly! There have been heresay reports of logging of native trees (about 15 years ago).

:

1 V

ľ

This relates to clause 3.2.12., KRP Management Plan Part 1

1080 POISON: COMMENTS

I have no objection to the use of 1080 to control pests in KRP and other Regional Council areas, but there are some points I would like to raise and ask the Council to consider implementing before it is used again:

1. Co-ordinate the dropping of 1080 within Councilland with DOC so that drops on adjacent lands, eg Tararua Forest Park and KRP can occur simultaneously.

In the past this appears not to have been the case, so there was a situation when WRC dropped 1080 around the Kaitoke area, preventing **me** walking the **dogs** into **the** Tauherenikau. Then after several **months** when it was **safe** to **do so**, DOC decided to drop 1080 on their side of the boundary, so another 6 months denial *of* use took **plaice.** Then **when** it was **safe to** take the dogs again, WRC decided to have another **drop**.

I was thus prevented from tramping with the **dogs** in that area for 18 months. There would have been many others in the same situation.

2.1 would plead that 1080 is not dropped to within 50 metres of the KRP boundary. It is not asking too much.

I foolishly took one of my dogs on the lead along the northern boundary ridge line above Norberts Creek and **above** the Hutt river last August and somehow he grabbed and ate a piece of bait and subsequently died. We were not in the Catchment area where the **bait** was supposed to have been dropped.

Now I know the area was plastered with signs, 'Donot take you dog into the area', but there was also a sign saying that it had not been dropped within the park. Now 1080 on or inside the boundary as far as Im concerned is within the park, and it shouldn't be. 1080 on the catchment side of the boundary is **outside** the park, what could be simpler than that?

There was a similar 'cock-up' of signage in Tunnel Gully Reserve at the entrance , during the last drop there, warning of 1080 and cyanide, **sa I didnt** take **my dogs** for 3 months (I go there almost every day) until told by Dean Harefeld that in fact there was none within the bushwalk area, and that it **had only** been dropped along the ridge above Tunnel Gully, and that the cyanide **was up** the spurs **leading to** the ridge top

The signs **DID** NOT give that vital information.

So I plead for explicit signs, that detail exactly where there is or is not 1080, not a massive 'blanket' of signs that say 1080 in the area when the signs dont define the actual area where poison is dropped.

	Wellington Regional Count
K D PROPERTY SERVICES THE SECTION MAINTENANCE SPECIALISTS	2 1 JUN 2004
DEAN BOWDEN (NZCS) PO BOX 37214 STOKES VALLEY LOWER HUTT Ph 04 526-2928 Ph 021 466-524 Fax no (04)526-2929 Email deam.fiona@xtra.co.nz	Doc. No. 213535 Referred to Date/Ini Mulainia Inf. ISmin-
Dean Bowden. 14.6.04 34 Waterworks road kaitoke.	
kaitoke regional Park Monagement Plan. Future management directions. Dear Trecia fru	ίН.,
Thankyon for inviting Submissions for consideration in Draft Plan. We have lived on works road for the past 7 is a orgoing involvement with the Park and Rangers. Over this period we have fostered the Parks a with platean School and enjoyed the reconciliant facili on offer immensionly and helped with Pest orestruct the planting.	pears and have ASSOCiation lites tion and
We fam a small block and during the peak Camp Sell gate Side produce eggs, fruit etc. The der that has steadily grown are the years has principled	ing period
that has steadily grown and the grows has principled to look at expanding the Service. Other park activities that have proved popular wi are eco - pursuits of rel feeding, observing and cycling. Echo 1005 Sammer holiday period we plan t	
For the 2005 Sammer holiday period we plan to a wider range of produce and hire out mountain for park Visitors. This raiser the issue " What	

there for other activities in the Park, including Commercial activities ? " We have good commication with Steve Educads and in the Past with Matt Ballentyne and Mink its Important to involve the Wellington Regional Countil in decisions about the appropriateness of our activities.

We have seen in Sanchravies overseas and our own karrori, Mt Bruce, Ofago Perinsula how Commercial activity can be operated in an anothernsive Manner. We have also seen how popular the eco activities are with family groups, that form an important core group of Campers in kaitoke.

We would like to see the way open in the new draft plan for these types of activities and next with the WRC the discuss how best to implement them.

Yours Sincerely Wint

Dear Bowden. Copies to Steve Edwards. Fraser Oliver. Wellington Regional Council

2 5 JUN 2004




Kaitoke Regional Park Management Plan Review

Submission Form

Name

Margaret (17 Shanly Street Upper Hutt) Organisation (if relevant)



The Kaitoke Regional Park Management Plan sets out a vision, objectivesand policies for management. it provides a framework for addressing issues across all the park in a comprehensive and consistent way. Currently we are reviewing the plan and we would like your feedback.

1. What do you like about the Park and its management?

It is 15 mins. drive from our home, & for over 40 years has been our favorite freinic (walking place, a in recent years, camping area too. The fack is always very tidy + the stiff friendly & telffel, & our children a now our groundchildren (from druckland) enjoy the orieddoors there - the swing bridge + buch walk is a real favorite with the given deheldren. We would not like to see commercial activities there - it is a wonderful place to enjoy! 2. What would you like to see improved within the Park or its management?

Joilet facilities are now inadequate for the big increase in numbers Using the parke. The block below the caretakers house has 2 for ladie, but one is quite ofter blocked a in the evenings there is often a queue of at least 10, & when only one is available, there can be a long wait, a it's not pleasant if it's raining too! More toilets are needed in the most used areas of the park, & also a drump site for portaloos. My husband says the men's toilets are also inadequate. 3. How would you like to see the Park in 20 years?

Don't effect to be around then!

Please send your submission to: Kaitoke Regional Park Management Plan Submissions Greater Wellington – The Regional Council, PO Box 11-646 Wellington, Or email them to parks@gw.govt.nz Submissions dose on June 30 2004



The Kaitoke Regional Park Management Plan sets out a vision, objectives and policies for management. It provides a framework for addressing issues across all the park in a comprehensive and consistent way. Currently we are reviewing the plan and we would like your feedback.

1. What do you like about the Park and its management?

- MAINTAINER TO A HIGH STANDARD - Excusion & CASUNG FACILITIES - BBQ. AREAD, ETC - LAYOUT OF UPPER & Lower CAMPING AREAD "Imagent OKKRE' POSITION & THE FART THAT HE IS LEVER MERCHIT

2. What would you like to see improved within the Park or its management?

- MAY BLE IN TIME - A B.B.Q. FREILITY IN UPPER CAMPING AREA. THEY CAN ALPO PROVIDE GREAT SHELTER IN A KAITOKE POWN-POUR - WATER POOLING AREAD IN LOWER How would you like to see the Park in 20 years? The New And Scappy 3. CONTROLLED & MAINTAINLED & LEFT TO DEULELOS NATURALY, AS IT IS TORAY

Please send your submission to: Kaitoke Regional Park Management Plan Submissions Greater Wellington - The Regional Council, PO Box 11-646 Wellington, Or email them to parks@gw.govt.nz Submissions close on June 30 2004

- 4. In the Park, which activity do you spend the most time doing:
 - (a) walking
 - (b) tramping
 - (c) camping
 - (d) swimming
 - (e) dog walking
 - (f) horse riding
 - (g) mountain biking
 - (h) V other (please add) ENJOYING THE NATURAL ENUIRONENT WHICH HAT BEEN CREATED WITHIN

16

5. What do you think are the Park's most important values?

- ROUDER MORE THAN ADEQUATELY FOR ALL OF THE ADOUE (Q.4.) - A GREAT PLACE TO DE-STRESS! - AND WHEN NOT POPULATED, A GREAT FOR A Do you have any comments on the current plan? 6. DOG TO STALTEN IT!

Lead



Kaitoke Regional Park Management Plan Review

17

Submission Form

Name Bruce Surley Organisation (If relevant) 1/1/1

	FILE REF PK 13/0(11)		
/	Doc. No. 21 Generred to MWalth	4870 Date/Int	
¢		-40	

The Kaitoke Regional Park Management Plan sets out a vision, objectives and policies for management. It provides a framework for addressing issues across all the park in a comprehensive and consistent way. Currently we are reviewing the plan and we would like your feedback.

What do you like about the Park and its management? 1.

a neat place for me to go with my labordor dog and walk

2. What would you like to see improved within the Park or its management?

nothing

3. How would you like to see the Park in 20 years?

Please send your submission to: Kaitoke Regional Park Management Plan Submissions Greater Wellington - The Regional Council, PO Box 11-646 Wellington, Or email them to parks@gw.govt.nz Submissions dose on June 30 2004

- In the Park, which activity do you spend the most time doing: 4. '-(ay walking
 - **(b)** tramping
 - (C) camping
 - (d) swimming
 - dog walking (e) (
 - horse riding (f)
 - (g) mountain biking
 - other (please add) (h)
- 5. What do you think are the Park's most important values?

Peaceful with lots of space in the pashdock areas - top and bottom

15

Do you have any comments on the current plan? 6.

Weington Regional Council 3 0 JUN 2004 Greater WELLINGTON THE REGIONAL COUNCIL FILE REF:

Kaitoke Regional Park Management Plan Review

Name MISCA Ralelett Organisation (If relevant) Locat

13/01 14 DOC. NO. 2148 Referred to Date/Int Midaht Kertou

The Kaiioke Regional Park Management Plan sets out a vision, objectives and policies for management. It provides a framework for addressing issues across all the park in a comprehensive and consistent way. Currently we are reviewing the plan and we would like your feedback.

1. What do you like about the Park and its management?

Visibility now of the vanges The high standard of grand maintenance Fuiendliness of the ranger

- 2. What would you like to see improved within the Park or its management? The continued evodication of the control gorse Acthung. Its unqueness attracts the right sold of People. The more you have to offer the more likely to attract the wore sold of People into the Place, davea.
- 3. How would you like to see the Park in 20 years? The continued high maintenance

Please send your submission to: Kaitoke Regional Park Management Plan Submissions Greater Wellington – The Regional Council, PO Box 11-646 Wellington, Or email them *to* parks@gw.god.nz Submissions close on June 30 2004

4. In the Park, which activity do you spend the most time doing:

- (a) / walking '
- (b) tramping
- (c) camping
- (d) swimming
 - (e) $\sqrt{\text{dog walking}}$
 - (f) horse riding
 - (g) mountain biking
 - (h) other (please add)
- 5. What do you think are the Park's most important values?

Sveat Place to unwind, It Promotes Good Circen & Clean Churana. Enables you to your your dogs when it's NOT Populated.

6. Do you have any comments on the current plan?



2(

SUBMISSION *For*

Greater Wellington - The Regional Council Kaitoke Regional Park Management Plan Review

NZ. Motor CaravanAssn. Inc.

The Association of Self-propelled Caravans

Wellington Regional Council 3 0 JUN 2004

25 June 2004

Kaitoke Regional Park Management Plan Greater Wellington – The Regional Council PO Box 11-646 Wellington

SUBMISSION FOR KAITOKE REGIONIAL PARK MANAGEMENT PLAN REVIEW

ORGANISATION

CONTACT NAME

NZ Motor Caravan Association Inc.

Nguyen Trinh Ly Resource Management Co-ordinator

ADDRESS FOR SERVICE:

NZ Motor Caravan Association Inc. PO Box 72147 PAPAKURA, AUCKLAND


Introduction

Motor caravan tourism is one of the fastest growing recreation activities within NZ. The NZ Motor Caravan Association Inc currently represents 13,520 family groups nationwide who own motorhomes (*total* df 25,194 adults). NZMCA membership has doubled since 1998. It is estimated we represent 75% of NZ private motorhome owners There are also currently around 2,500 rental motorhomes available, which are fully booked and therefore on the roads every day during peak periods.

The purpose of the New Zealand Motor Caravan Association Inc is to foster and advance the Motor Caravan movement by providing relevant services and information, promoting fellowship, vehicle safety, road courtesy and protection of the environment.

The association actively promotes self-containment *for motor caravans* and all members, whether self contained or not, must comply with the NZMCA Code of Conduct.

22



1. <u>Specific provisions this submission relates to:</u>

3.4.10 Camping and Caravans Policy: (1), **(2)**, (3), (4),

2. <u>NZMCA supports these provisions, but seeks amendments</u>

3. <u>Reason</u>

NZMCA supports policy 3.4.10 Camping and Caravans provisions but wish to advise Regional Council to clarify parts of the policy.

We seek clarification of Policy 3.4.10 *Camping and Caravans*. The activity of 'camping' and 'motorhome recreation' is very different and they can not be classified together as one activity.

Travelling by motorhome is one of New Zealand's fastest growing recreational activities. Unlike other methods of touring, Motorhomes allow you privacy, the opportunity to take pets, and to visit friends and family without the requisite of 'home invasion'. Motorhome provide the room for you to travel with your friends or family with sizeable recreational equipment, *while* Still in *comfort*. motorhome travel is alluring to those who enjoy outdoor nature and the various wonders of New Zealand.

Motorhomes also give the less mobile, older or handicapped people, the ability to spend time in camping areas otherwise inaccessible to them. They give people the choice to travel at any time of year without weeks of planning and booking, while giving access to remote areas of the New Zealand landscape.

NZMCA actively encourages our members to certify their vans under the NZS 5465:2001, *New Zealand Standard for the Serf Containment* of *Motor Caravans and Caravans*. A certificated self-contained motorhome is designed to have no adverse effects on the environment and present no **risk** to public health. It is designed to completely meet the ablutionary and sanitary needs of the occupants for a minimum of three days *without requiring any external services or discharging any waste*. With more and more certificated self contained vehicles touring NZ, we hope council will support tourism and recreation by allowing independent overnight rest areas for these motorhome travellers.

The members of our association are very fond of reserves, parks and other public places in the Wellington region. As an environmentally friendly association, we reinforce members to comply with local animal control Bylaws, clean disposal of waste, respect restrictions, keeping site clean and abide by NZMCA regulations.

4. <u>Suggested amendments/Decision Sought</u>

Retain the policy in conjunction with the park recreation objectives

2.4 Recreation (1) *"Toprovide for a wide range of outdoor recreation activities"*

Suggested amendments for Policy 3.4.10 Camping and Caravans Separate the policy into two policies

- (1) Camping
- (2) Motorhomes and Caravans

Amend policy 3.4.10 Camping and Caravans, policy part (3),(4) State the conditions of overnight (*inbrief*) *i.e. Independent overnight stays is allowed for maximum of two nights for certificate self contained vehicles*

List the areas that <u>allow</u> independent overnight stays for certificated self contained vehicles

List the areas that <u>prohibit</u> independent overnight stays for certificated self contained vehicles

Council should consider listing these areas to reinforce which areas are allowed and which areas area prohibited. Park Ranger can then remove or fine those that stay overnight at prohibited areas. NZMCA reinforce council to insert clear signage in areas.

Note: Please read 'What is self Containment' leaflet for further information on self containment.

NZMCA hope Council looks favourably on our requests and I look forward to being further involved in the development of the Kaitoke Regional Park Management Plan.

5. <u>Hearing</u>

Speak to support this submission:

] YES



If there are *any* meetings and events regarding motor caravan matters, please notify us. We may wish to attend.

ngunt

Nguyen Trinh Ly Resource Management Co-ordinator