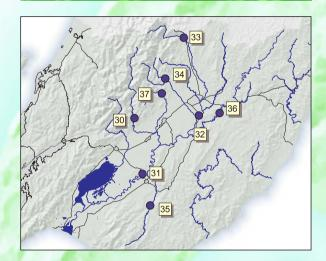
Wairarapa Rivers 08 322 0669



Rainfall

d

River

Wind

Lake



Wairarapa Rainfall and Lakes
08 322 9069

Hints



Replay press 7 to replay 10 seconds



Pause press 8 to pause and to restart



Fast Forward press 9 to fast forward 10 seconds

The Wellington Regional Council and NIWA – Wellington maintain the monitoring stations used to provide this service.

Disclaimer

The Wellington Regional Council has exercised all reasonable skill and care in controlling the features of this facility, the data provided is provisional. The Wellington Regional Council and NIWA give no guarantees, nor shall be liable for any damage or loss suffered due to the use of this data.

Contact Details

If you would like further information on any aspect of this facility, please contact:

Wellington:

Resource Information Section Telephone 04 384 5708 Free Phone 0800 496 734 Facsimile 04 385 6960

Wairarapa:

Resource Investigation Section Telephone 06 378 2484 Facsimile 06 378 2146

http://www.wrc.govt.nz



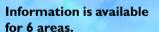


Hydroline

For river, rainfall and lake level information

The Wellington Regional Council has developed a River, Lake and Rainfall Infoline that provides easy access to river, lake and rainfall information in the Wellington Region.

Data is automatically updated between three and six hours and more frequently during floods.



- Kapiti Coast
- Wellington City/Porirua
- Hutt Valley
- Wainuiomata/Orongorongo
- Wairarapa Rivers
- Wairarapa Rainfall & Lakes

Calls cost 12 cents per minute.





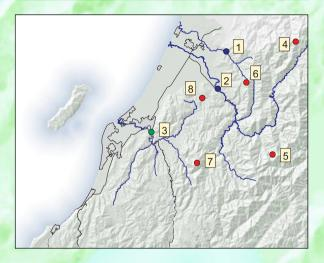
No: Station Name Information

110.	Station Name	mormacio
1	Waitohu at Water Supply Intake	River
2	Otaki at Pukehinau	River
3	Waikanae at Water Treatment Plant	River/Rainfall
4	Oriwa	Rainfall
5	McIntosh	Rainfall
6	Taungata	Rainfall
7	Kapakapanui	Rainfall
8	Transmission Lines	Rainfall
9	Hutt at Kaitoke	River
10	Hutt at Te Marua	River/Rainfall
П	Mangaroa at Te Marua	River
12	Akatarawa at Cemetery	River/Rainfall
13	Hutt at Birchville	River
14	Hutt at Taita Gorge	River
15	Hutt at Estuary Bridge	River/Tide
16	Warwicks	Rainfall
17	Phillips	Rainfall
18	Centre Ridge	Rainfall
19	Tasman Vaccine Ltd	Rainfall
20	Shandon Golf Club	Rainfall
21	Wainuiomata at Manuka Track	River
22	Wainuiomata at Leonard Wood Park	River
23	Skull Gully	Rainfall
24	Orongo Swamp	Rainfall
25	Porirua at Town Centre	River
26	Wayne's Mistake	Rainfall
27	Seton Nossiter Park	Rainfall
28	Regional Council Centre	Rainfall
29	Queen's Wharf	Tide
30	Waiohine at Gorge	River
31	Ruamahanga at <mark>Waiheng</mark> a	River
32	Ruamahanga at War <mark>dell</mark> s	River
33	Ruamahanga at Mt Bruce	River
34	Waingawa at Upper Ka <mark>ituna</mark>	River
35	Huangarua at Hautotara	River
36	Taueru at Te Weraiti	River
37	Mangatarere at Gorge	River
38	Angle Knob	Rainfall
39	Bull Mound	Rainfall
40	Tanawa Hut	Rainfall
41	Masterton at WRC Office	Rainfall
42	Lake Wairarapa at Burlings	Lake
43	Lake Onoke at Lake Ferry	Lake/Status/Wir
4.4	Dawn Casaa	Lales/Casaces/\A/:

Lake/Status/Wind

Barrage Gates

Kapiti Coast 08 322 0150



Rainfall

Tide

River

River/Rainfall



Wellington City/Porirua
08 322 0190

Hutt Valley 08 322 0170



Rainfall

Tide

River

River/Rainfall



Wainviomata/Orongorongo
08 322 0650