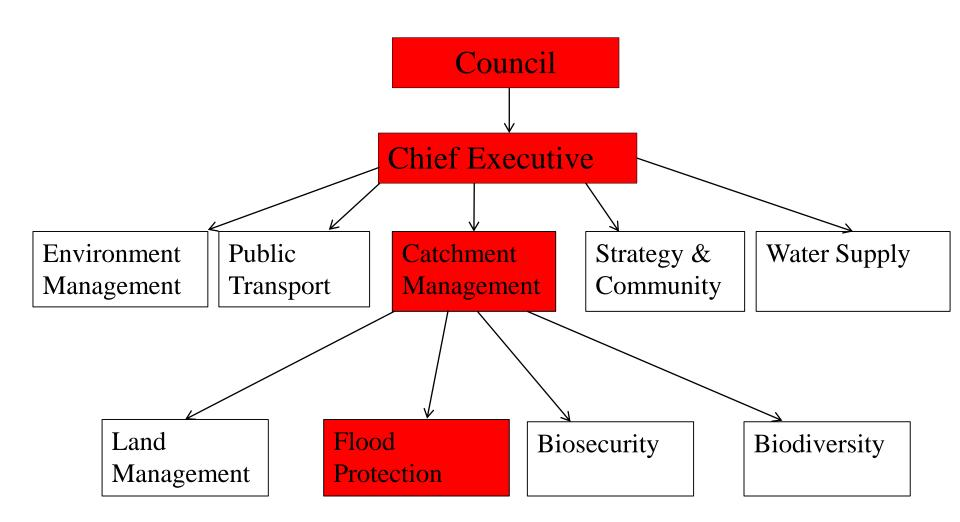
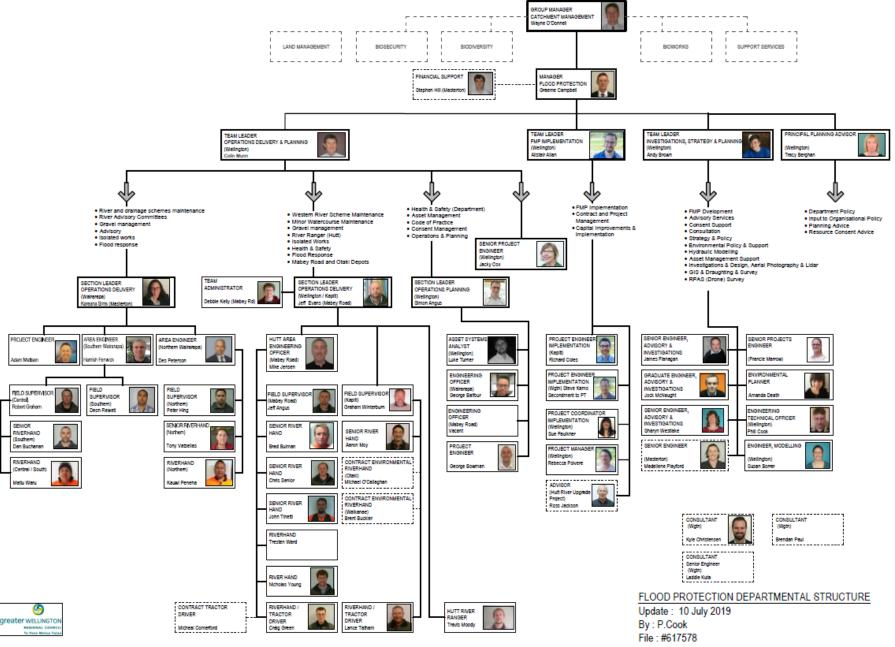
Whaitua te Whanganui a Tara

Te Awa Kairangi and Flood Protection

July 2019







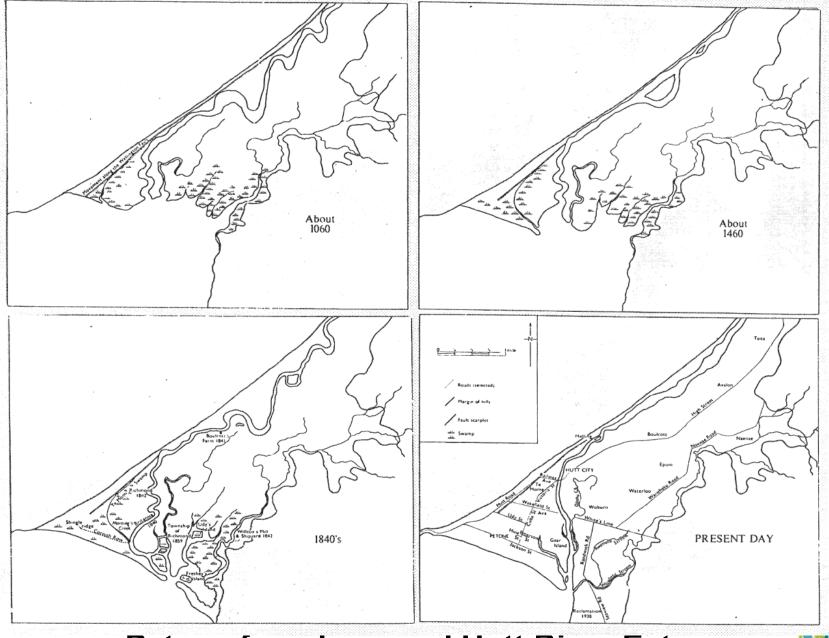
Presentations Today

- Recent development on the Floodplain
- The work we currently do
- Opportunites into the future



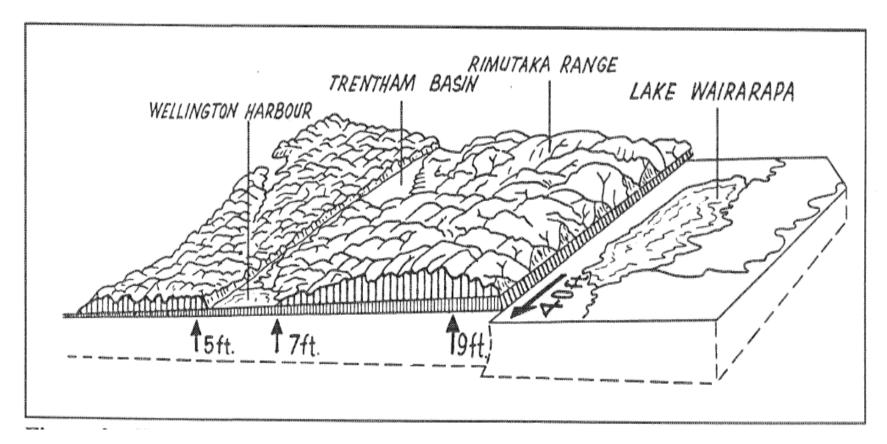
DEVELOPMENT ON THE FLOODPLAIN





Petone foreshore and Hutt River Estuary

Greater WELLINGTON
REGIONAL COUNCIL
Te Pane Matua Taiao



Fault movement, 1855 earthquake

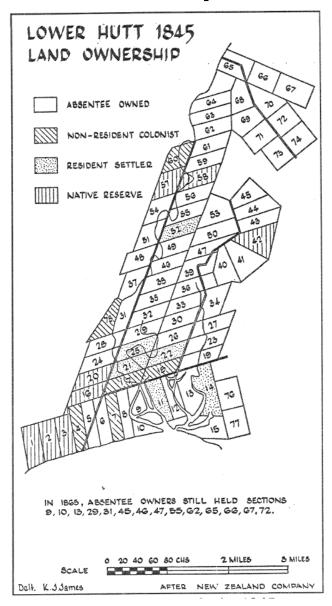


Port Nicholson from the Hills above Petone, 1847



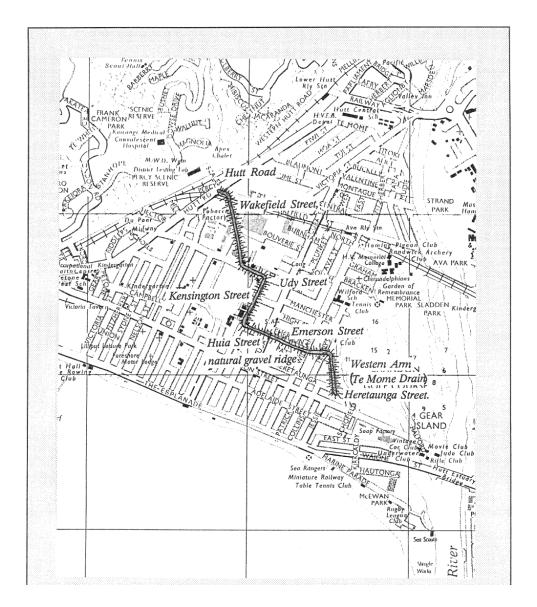


Land ownership in 1845





1894 Petone Stopbank





1898 Flood, Hutt River





NATURE IN COLOUR

SEA BIRDS ALBUM

A NOTABLE PUBLICATION

RAIL & ROAD SERVICES

★ ★ DAMAGE IN SUBURBS FLOOD IN HUTT VALLEY

All Photographs by 'Evening Post' Staff Photographers.



















SOCIAL SECURITY


WORK REVIEWED

ADDRESS BY MINISTER

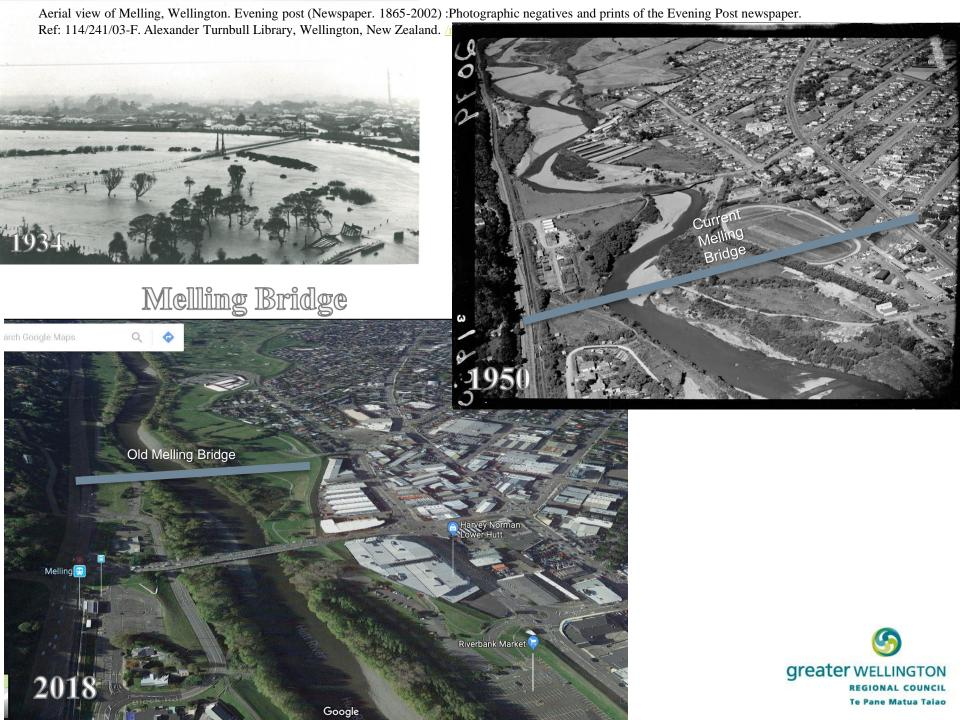
WORK PRAISEL CORRESPONDENCE SCHOOL

"Evening Post" **Photographs**












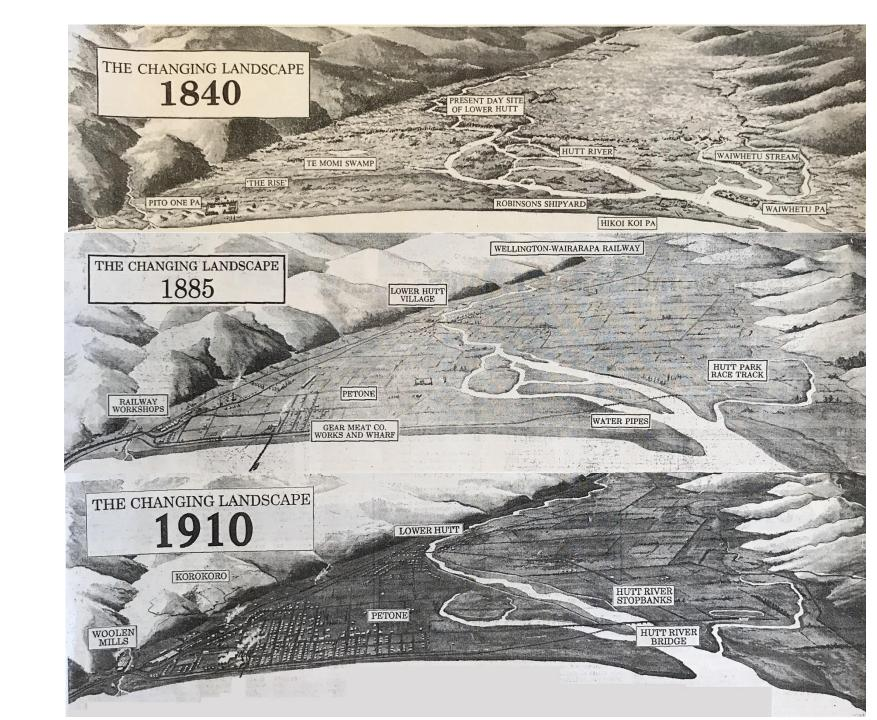










greater WELLINGTON
REGIONAL COUNCIL
Te Pane Matua Taiao







Lower Hutt today showing reclaimed land







AERIAL PHOTOGRAPH DATED: 1943




AERIAL PHOTOGRAPH DATED: 1974



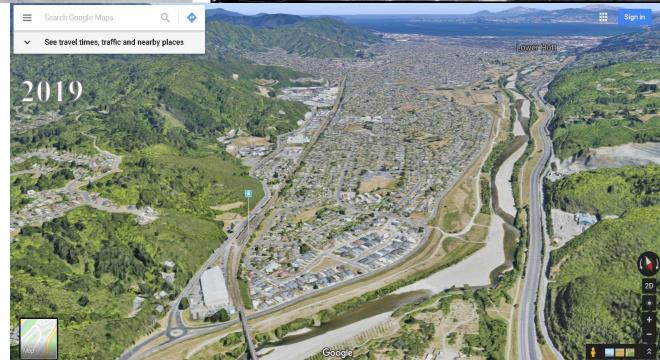








Pomare

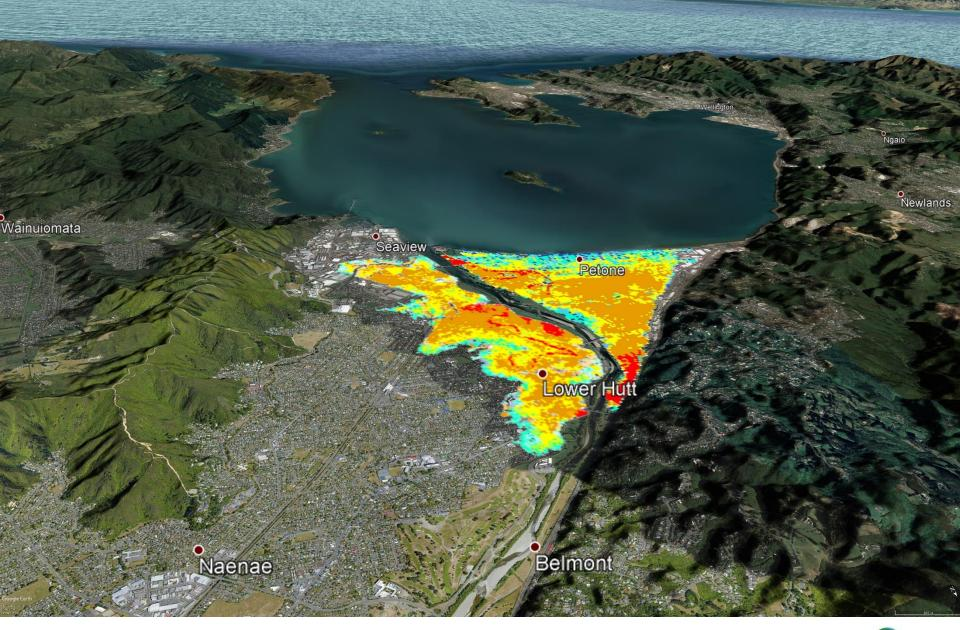


River Road Construction - 1986











WHAT WE DO AND WHY

